Town of Dumfries Council Meeting Packet



Derrick R. Wood, Mayor Monaé S. Nickerson, Vice Mayor Tyrone Brown, Councilmember Shaun Peet, Councilmember Selonia B. Miles, Councilmember Cydny A. Neville, Councilmember Brian K. Fields, Councilmember

Keith C. Rogers, Jr., Town Manager Sharon E. Pandak, Town Attorney Tangi R. Hill, Town Clerk

October 5, 2022



DUMFRIES, VIRGINIA Virginia's Oldest Continuously Chartered Town CHARTERED 1749 INCORPORATED 1961 John Wilmer Porter Municipal Building 17739 Main Street, Suite 200 Dumfries, Virginia 22026 Tel: 703-221-3400 / Fax: 703-221-3544 www.dumfriesva.gov

DUMFRIES TOWN COUNCIL MEETING WEDNESDAY, OCTOBER 5, 2022 AT 7:00 PM COUNCIL CHAMBERS

- I. Call to Order and Roll Call
- II. Moment of Silent Prayer
- III. Pledge of Allegiance
- IV. Adoption of Agenda
- V. Approval of Minutes
 - A. Dumfries Town Council Meeting Minutes September 20, 2022 (Pages 1-2)
- VI. Citizen Comment Period
- VII. Mayor & Council Comment
- VIII. Action Items (Public Hearings)
 - A. Resolution for ZTA-2022-001 Concerning Comprehensive Sign Plan Public Hearing (Pages 3-12)
 - B. Initiating Resolution to Schedule a Public Hearing for CSP2022-001 with Town Council **Public Hearing Date of October 18, 2022** (Page 13-39)
- IX. Adjournment

DUMFRIES TOWN COUNCIL MEETING MINUTES TUESDAY, SEPTEMBER 20, 2022

MEETING HELD IN COUNCIL CHAMBERS

A video recording of this meeting is available on the Town's Website at <u>www.dumfriesva.gov</u> and YouTube Channel at <u>https://youtu.be/icmzrgHQm74</u>

I. Call to Order and Roll Call

At 7:00 PM, Mayor Wood called the meeting to order. The following members were recorded as present: Brown, Fields, Miles, Nickerson, and Wood; Neville was absent.

II. Invocation

Invocation was led by Rev. Dr. Chrystal M. Woodard, Pastor of Dumfries United Methodist Church.

III. Pledge of Allegiance

IV. Adoption of the Agenda

On a motion made by Councilwoman Miles, seconded by Councilman Fields, to adopt the agenda moving Item V.A. Awards and Proclamations – Proclamation Recognizing National Hispanic Heritage Month to Item IX.B. Action Item. Vote 6-0-0 (Yes: Brown, Fields, Miles, Peet, Nickerson, and Wood; No: N/A; Abstain: N/A)

V. Awards and Proclamations

Proclamation Recognizing National Hispanic Heritage Month

This item was moved to IX.B.

VI. Approval of the Minutes

On a motion made by Councilman Peet, seconded by Councilman Brown to approve the minutes of the September 6, 2022, Town of Dumfries Council meeting. Vote 6-0 (Yes: Brown, Fields, Miles, Peet, Nickerson, and Wood; No: N/A; Abstain: N/A).

VII. Citizen Comment Period

VIII. Reports and Presentations

Town Manager Keith Rogers presented the Town Manager's Report.

IX. Action Item

Public Hearing for ZTA2022-001 – Continued to the October 5, 2022 Council Meeting

On a motion made by Councilman Peet, seconded by Councilman Fields to continue the public hearing for ZTA2022-001 with Town Council Public Hearing Date of October 5, 2022. Vote 6-0-0 (Yes: Brown, Fields, Miles, Nickerson, Peet, and Wood; No: N/A; Abstain: N/A)

Proclamation Recognizing National Hispanic Heritage Month

Mayor Wood presented the Proclamation Recognizing National Hispanic Heritage Month to Delegate Elizabeth Guzman.

X. Adjournment

Mayor Wood adjourned the meeting at 8:00 PM.

AT A REGULAR MEETING OF THE DUMFRIES TOWN COUNCIL HELD VIRTUALLY ON OCTOBER 5, 2022: ON A MOTION DULY MADE BY _______, AND SECONDED BY _______, THE FOLLOWING ORDINANCE WAS ADOPTED BY THE DUMFRIES TOWN COUNCIL WITH THE FOLLOWING VOTE:

Tyrone A. Brown, ____; Brian K. Fields, ___; Selonia B. Miles, ___; Cydny A. Neville, ___; Monae S. Nickerson, ___; Shaun R. Peet, ___; Derrick R. Wood, ___;

ORDINANCE APPROVING ZONING TEXT AMENDMENT ZTA2022-001, TO AMEND CHAPTER 70, SECTIONS 70-1,70-14(j) AND 70-535. (15) TO ADD THE DEFINITION, APPROVAL PROCESS, AND REGULATIONS OF A COMPREHENSIVE SIGN PLAN TO THE ZONING ORDINANCE.

WHEREAS, at its October 5, 2022, meeting, the Town Council discussed amendments to the Town Code, Chapter 70, Sections 70-1,70-14(J) And 70-535. (15) To Add the Definition, Approval Process, And Regulations of a Comprehensive Sign Plan To The Zoning Ordinance.; and

WHEREAS, pursuant to Va. Code § 15.2-2286(A)(7) the Town Council has the authority to amend Chapter 70 of the Code of the Town of Dumfries, the Town's Zoning Ordinance; and

WHEREAS, in its initiating resolution for the proposed zoning text amendment ZTA2022-001, the Town Council referred the proposed zoning text amendments to the Planning Commission and requested the Planning Commission to review the proposed zoning text amendments and provide Town Council with its recommendation thereon; and

WHEREAS, on September 12, 2022, the Planning Commission conducted a duly advertised and noticed public hearing on the proposed zoning text amendments and recommended to the Town Council approval of the proposed zoning text amendment ZTA2022-001; and

WHEREAS, the Town staff has presented to the Town Council a staff report on the proposed zoning text amendments, which recommends approval of the proposed zoning text amendment ZTA2022-001; and

WHEREAS, on October 5, 2022, the Town Council conducted a duly advertised and noticed public hearing at which members of the public were offered an opportunity to speak to the Town Council regarding the proposed zoning text amendments; and **WHEREAS**, the Town Council is of the opinion that the proposed zoning text amendments are reasonable and proper and should be approved.

NOW, THEREFORE, BE IT RESOLVED that the Town Council of the Town of Dumfries on this 5th day of October 2022 does hereby approve and adopt the proposed zoning text amendment, ZTA2022-001 as follows:

Sec.70-1 Definitions

Communications facilities, public. Any land area, structure, and equipment affixed to land or structures, singly or in any combination, used in telecommunications, telephone, telegraph, radio or television operations, or other operations involving the transmitting, receiving or exchanging of information over wires, cables, fibers, light beams or by energy signals through the atmosphere; where without regard to actual ownership, such use is for any purpose other than private use as defined by this chapter in the term "private communications facilities."

Comprehensive Sign Plan- A graphic representation, with sign specifications, detailing a plan of all signage proposed for a particular structure, lot, or development.

Comprehensive plan. The comprehensive plan for the Town of Dumfries, Virginia including those maps, plats, charts, and descriptive matter that have been formally adopted by the Town Council and as amended.

Sec. 70-14(j). - Illumination

(1) The light from any illuminated sign shall not cause direct glare into or upon any building or property other than the building or property to which the sign may be related.

(2) No colored lights shall be used at any location or in any manner so as to be confused with, or constituted as, traffic-control devices.

(3) Neither the direct nor reflected light from primary light sources shall create a traffic hazard to operators of motor vehicles on public thoroughfares.

(4) No exposed reflective-type bulbs and no strobe or incandescent lamp which exceeds 15 watts shall be used on the exterior surface of any sign so as to expose the face of the bulb, light, or lamp to any public street or adjacent property.

(5) Electronic display signs shall be permitted in the following ways:

a. Electronic display signs require a sign permit as provided in Sec. 70-14(b) of this chapter.

b. Electronic display signs are only permitted on public property and for public use, or <u>as a part</u> of an approved Comprehensive Sign Plan within the PMUD Zoning District. All Electronic Display Sign Requirements shall apply to Comprehensive Sign Plans.

c. Any electronic display signs shall contain only static messages, changed through subtle transitions that do not have the appearance of moving, scrolling, fading, flashing, or travelling text or images.

d. Each message shall be displayed for a minimum of five (5) seconds between transitions.

e. The electronic display sign shall contain a default mechanism that shall cause the sign to revert immediately to a black screen if the sign malfunctions.

f. The background of the sign face of the electronic display shall not be white, off-white, or yellow.

g. The electronic display shall include a photocell to control brightness and shall automatically dim at sunset to a nighttime level of 40-100 nits.

h. <u>Electronic display signs shall be permitted as freestanding signs, or as a building sign that is</u> approved as part of a Comprehensive Sign Plan.

i. <u>Unless a comprehensive sign plan is submitted</u>, only one electronic display sign is allowed per lot, such that the electronic display portion of a freestanding sign shall not exceed 75 square feet and the electronic display portion of a building-mounted sign shall not exceed 1.5 times the building's linear frontage. Additional electronic signs with additional size maximums may be permitted as part of a Comprehensive Sign Plan.

j. The area of the display screen or the portion of an electronic display sign that can otherwise change its content shall not exceed more than 50% of the maximum allowable area of that freestanding sign.

<u>k</u>. When in the viewshed of residential community(s), the Comprehensive Sign Plan shall define the hours of operation of the electronic display sign.

Sec. 70-535.15. – Sign Regulations in the PMUD Zoning District


Signage shall be in accordance with a comprehensive sign plan submitted in connection with the master zoning plan.

<u>Alternative Sign Regulations in the PMUD Zoning District– Comprehensive Sign Plan (CSP).</u> <u>Alternative sign regulations for permitted signs may be approved with the submission of a</u> <u>Comprehensive Sign Plan which complies with all regulations set forth in Section 70-14 of the</u> <u>Zoning Ordinance.</u> Applications for approval of Comprehensive Sign Plans shall be made in accordance with the procedures for a Conditional Use application as set forth in Section 70-10 except that the Issues for Consideration shall be as set forth in Section 70-535.15. Comprehensive Sign Plans shall be submitted prior to receival of the first occupancy permit for the project. The fee shall be that of a Category C Conditional Use Permit application as outlined in the Town Fee Schedule.

(a) Approval of revisions to approved Comprehensive Sign Plans may be requested and shall be limited to 1) addition of a sign category and/or individual use/user not addressed in the approved CSP, or 2) revision to a sign category that was addressed in the approved CSP. Such revisions shall be reviewed for consistency with the approved Comprehensive Sign Plan. Requests for revisions shall be submitted to the Planning Director or its designee and shall be evaluated administratively by the standards set forth in Section 70-535.15(a).

1. In addition, any application for a Comprehensive Sign Plan shall include the following materials: A statement of justification, addressing whether and how each sign proposed by the Comprehensive Sign Plan would:

- a. <u>Assist motorists, bicyclists and/or pedestrians in finding a location without difficulty or confusion;</u>
- b. <u>Clearly identify places of business or communities</u>, while avoiding <u>unnecessary redundancy</u>;
- c. <u>Demonstrate compatibility with, and be subordinate to, the structures and</u> <u>land uses referenced by the sign;</u>
- d. <u>Address light pollution impacts with night- sky friendly equipment and operations;</u>
- e. Incorporate energy efficient measures, where possible; and
- f. <u>Provide a sufficient number of graphic messages or displays without</u> <u>creating competing demands for visual attention.</u>
- g. Minimize impacts on Historic Properties, if applicable to the site.



Staff Report

Zoning Text Amendment, ZTA 2022-001: To amend Chapter 70 of the Town Code, the Town of Dumfries Zoning Ordinance to: Add the Definition, Approval Process, and Regulations of a Comprehensive Sign Plan to the Zoning Ordinance.

| То: | Town of Dumfries Town Council |
|-------|--|
| From: | Nick Cicero, Planner, Department of Planning and Community Development |
| Date: | September 20, 2022 |

PURPOSE

On September 6, 2022, the Town Council initiated zoning text amendments (ZTA) to Chapter 70 of the Town Code and directed both staff and the Planning Commission to review the ZTA and provide recommendations. The ZTA includes amendments to Chapter 70, Secs. 70-1,70-14(J) and 70-535.15.

SUMMARY OF AMENDMENTS

The Planned Mixed-Use District (PMUD) was originally adopted on April 5, 2016, to allow for a harmonious mix of commercial and residential uses in one zoning district. The Town has had multiple properties rezoned to this Zoning District since its inception, however, only one development has been fully constructed.

An oversight on the prior PMUD zoning text amendment was the need for the definition and regulations for Comprehensive Sign Plans, as required per Sec. 70-535.15 of the Zoning Ordinance. Without these components, staff has been unable to enforce this regulation during the rezoning process. The proposed amendments, addressing new regulations and process, will provide the Town the basis for such sign regulation.

These regulations will allow for:

- 1. Flexibility from the existing Sign Ordinance.
- 2. Planning Commission and Town Council review through a conditional use permit process.
- 3. Streamline the Sign Permit approval process for large scale developments.

By following the same process as the Conditional Use Permit Process (Planning Commission and Town Council Public Hearings), citizens, council members and commissioners may provide input and have an open dialogue with applicants regarding the following:

- Sign Number
- Sign Type
- Sign Size
- Sign Height
- Sign Location
- Sign Lighting

The applicant will also be required to submit a Statement of Justification setting forth how each sign addresses the following:

- a. Assist motorists, bicyclists and/or pedestrians in finding a location without difficulty or confusion;
- b. Clearly identify places of business or communities, while avoiding unnecessary redundancy;
- c. Demonstrate compatibility with, and be subordinate to, the structures and land uses referenced by the sign;
- d. Address light pollution impacts with dark sky friendly equipment and operations.
- e. Incorporate energy efficient measures, where possible;
- f. Provide a sufficient number of graphic messages or displays without creating competing demands for visual attention; and
- g. Minimize impacts on Historic Properties if applicable to the site.

SUMMARY & RECOMMENDATION

Staff recommends that the Planning Commission and Town Council adopt ZTA2022-001. This amendment will enable staff to regulate Comprehensive Sign Plans in the PMUD Zoning District while allowing both the Planning Commission and Town Council to provide input on the proposed signage of large development projects.

STAFF CONTACT: Nick Cicero, Planner, Department of Planning and Community Development (703) 221-3400, ext. 140

DUMFRIES, VIRGINIA Virginia's Oldest Continuously Chartered Town



John Wilmer Porter Municipal Building 17739 Main Street, Suite 200 Dumfries, Virginia 22026 Tel: 703-221-3400/Fax: 703-221-3544 www.dumfriesva.gov

CHARTERED 1749 INCORPORATED 1961

| DATE: | June 21, 2022 |
|-------|--|
| TO: | Sharon Pandak, Interim Town Attorney |
| FROM: | Nick Cicero, Planner |
| RE: | Proposed Comprehensive Sign Package Language |

Sharon,

Following our meeting last week, I compiled relevant language for the definition and process for Comprehensive Sign Plan approvals in the PMUD Zoning District. The content includes minor changes to the previously adopted Electronic Display Sign Ordinance to allow developers to present and obtain approval of electronic display signs as a part of Comprehensive Sign Plans for properties in the PMUD Zoning District only. Below is the proposed language.

Sec.70-1 Definitions

Communications facilities, public. Any land area, structure, and equipment affixed to land or structures, singly or in any combination, used in telecommunications, telephone, telegraph, radio or television operations, or other operations involving the transmitting, receiving or exchanging of information over wires, cables, fibers, light beams or by energy signals through the atmosphere; where without regard to actual ownership, such use is for any purpose other than private use as defined by this chapter in the term "private communications facilities."

<u>Comprehensive Sign Plan- A graphic representation, with sign specifications, detailing a plan of all</u> signage proposed for a particular structure, lot, or development.

Comprehensive plan. The comprehensive plan for the Town of Dumfries, Virginia including those maps, plats, charts, and descriptive matter that have been formally adopted by the Town Council and as amended.

Sec. 70-14(j). - Illumination

(1) The light from any illuminated sign shall not cause direct glare into or upon any building or property other than the building or property to which the sign may be related.

(2) No colored lights shall be used at any location or in any manner so as to be confused with, or constituted as, traffic-control devices.

(3) Neither the direct nor reflected light from primary light sources shall create a traffic hazard to operators of motor vehicles on public thoroughfares.

DUMFRIES, VIRGINIA Virginia's Oldest Continuously Chartered Town



CHARTERED 1749 INCORPORATED 1961

(4) No exposed reflective-type bulbs and no strobe or incandescent lamp which exceeds 15 watts shall be used on the exterior surface of any sign so as to expose the face of the bulb, light, or lamp to any public street or adjacent property.

(5) Electronic display signs shall be permitted in the following ways:

a. Electronic display signs require a sign permit as provided in Sec. 70-14(b) of this chapter.

b. Electronic display signs are only permitted on public property and for public use, or <u>as a part of</u> <u>an approved Comprehensive Sign Plan within the PMUD Zoning District. All Electronic Display</u> <u>Sign Requirements shall apply to Comprehensive Sign Plans.</u>

c. Any electronic display signs shall contain only static messages, changed through subtle transitions that do not have the appearance of moving, scrolling, fading, flashing, or travelling text or images.

d. Each message shall be displayed for a minimum of five (5) seconds between transitions.

e. The electronic display sign shall contain a default mechanism that shall cause the sign to revert immediately to a black screen if the sign malfunctions.

f. The background of the sign face of the electronic display shall not be white, off-white, or yellow.

g. The electronic display shall include a photocell to control brightness and shall automatically dim at sunset to a nighttime level of 40-100 nits.

h. <u>Electronic display signs shall be permitted as freestanding signs, or as a building sign that is approved as part of a Comprehensive Sign Plan</u>.

i. Unless a comprehensive sign plan is submitted, only one electronic display sign is allowed per lot, such that the electronic display portion of a freestanding sign shall not exceed 75 square feet and the electronic display portion of a building-mounted sign shall not exceed 1.5 times the building's linear frontage. Additional electronic signs with additional size maximums may be permitted as part of a Comprehensive Sign Plan.

j. The area of the display screen or the portion of an electronic display sign that can otherwise change its content shall not exceed more than 50% of the maximum allowable area of that freestanding sign.

<u>k. When in the viewshed of residential community(s), the Comprehensive Sign Plan shall define</u> the hours of operation of the electronic display sign.





John Wilmer Porter Municipal Building 17739 Main Street, Suite 200 Dumfries, Virginia 22026 Tel: 703-221-3400/Fax: 703-221-3544 www.dumfriesva.gov

CHARTERED 1749 INCORPORATED 1961

Sec. 70-535.15. – Sign Regulations in the PMUD Zoning District

Signage shall be in accordance with a comprehensive sign plan submitted in connection with the master zoning plan.

Alternative Sign Regulations in the PMUD Zoning District– Comprehensive Sign Plan (CSP). Alternative sign regulations for permitted signs may be approved with the submission of a Comprehensive Sign Plan which complies with all regulations set forth in Section 70-14 of the Zoning Ordinance. Signage in the PMUD Zoning District shall not require an certificate of appropriateness from the Architectural Review Board.

Applications for approval of Comprehensive Sign Plans shall be made in accordance with the procedures for a Conditional Use application as set forth in Section 70-10 except that the Issues for Consideration shall be as set forth in Section 70-535.15. Comprehensive Sign Plans shall be submitted prior to receival of the first occupancy permit for the project. The fee shall be that of a Category C Conditional Use Permit application as outlined in the Town Fee Schedule.

(a) Approval of revisions to approved Comprehensive Sign Plans may be requested and shall be limited to 1) addition of a sign category and/or individual use/user not addressed in the approved CSP, or 2) revision to a sign category that was addressed in the approved CSP. Such revisions shall be reviewed for consistency with the approved Comprehensive Sign Plan. Requests for revisions shall be submitted to the Planning Director or its designee and shall be evaluated administratively by the standards set forth in Section 70-535.15(a).

1. In addition, any application for a Comprehensive Sign Plan shall include the following materials: A statement of justification, addressing whether and how each sign proposed by the Comprehensive Sign Plan would:

- a. <u>Assist motorists, bicyclists and/or pedestrians in finding a location without</u> <u>difficulty or confusion;</u>
- b. <u>Clearly identify places of business or communities, while avoiding unnecessary</u> <u>redundancy;</u>
- c. <u>Demonstrate compatibility with, and be subordinate to, the structures and land</u> <u>uses referenced by the sign:</u>
- d. <u>Address light pollution impacts with night- sky friendly equipment and operations:</u>
- e. Incorporate energy efficient measures, where possible; and
- f. <u>Provide a sufficient number of graphic messages or displays without creating</u> <u>competing demands for visual attention.</u>
- g. <u>Minimize impacts on Historic Properties, if applicable to the site.</u>

DUMFRIES, VIRGINIA Virginia's Oldest Continuously Chartered Town



John Wilmer Porter Municipal Building 17739 Main Street, Suite 200 Dumfries, Virginia 22026 Tel: 703-221-3400/Fax: 703-221-3544 www.dumfriesva.gov

CHARTERED 1749 INCORPORATED 1961

Sincerely,

Mick Cilla

Nick Cicero, Planner

CC: Keith Rogers Jr.- Town Manager Jonet Prevost White- Public Works Director Larry Marcus- Wallace Montgomery

AT A REGULAR MEETING OF THE DUMFRIES TOWN COUNCIL HELD OCTOBER 5, 2022 : ON A MOTION DULY MADE BY ______, AND SECONDED BY ______, THE FOLLOWING RESLUTION WAS ADOPTED BY THE DUMFRIES TOWN COUNCIL WITH THE FOLLOWING VOTE:

Tyrone A. Brown, ____; Brian K. Fields, ___; Selonia B. Miles, ___; Cydny A. Neville, ___; Monae S. Nickerson, ___; Shaun R. Peet, ___; Derrick R. Wood, ___;

RESOLUTION TO INITIATE AND AUTHORIZE THE TOWN MANAGER TO SCHEDULE PUBLIC HEARINGS FOR COMPREHENSIVE SIGN PLAN CSP2022-001, FILED FOR 3730 GREENTREE LANE BY COLONIAL DOWNS GROUP, LLC.

WHEREAS, a Comprehensive Sign Plan was filed by Colonial Downs Group, LLC.;

WHEREAS, the Town Council desires the Department of Planning & Community Development to provide a staff report and recommendation to the Planning Commission and to the Town Council for the proposed CSP2022-001; and

WHEREAS, the Town Council desires CSP2022-001 be forwarded to the Planning Commission for public hearing, review, and recommendation to Town Council; and

WHEREAS, pursuant to the requirements in the Town Code and all other applicable laws, the Town Council further desires to deliberate upon and review CSP2022-001 and provide the public the opportunity to be heard on proposed Comprehensive Sign Plan.

NOW, THEREFORE, BE IT RESOLVED by Town Council that the Town Manager is authorized to advertise public hearings to consider action on proposed CSP2022-001 before the Planning Commission and the Town Council, respectively.

By Order of Council:

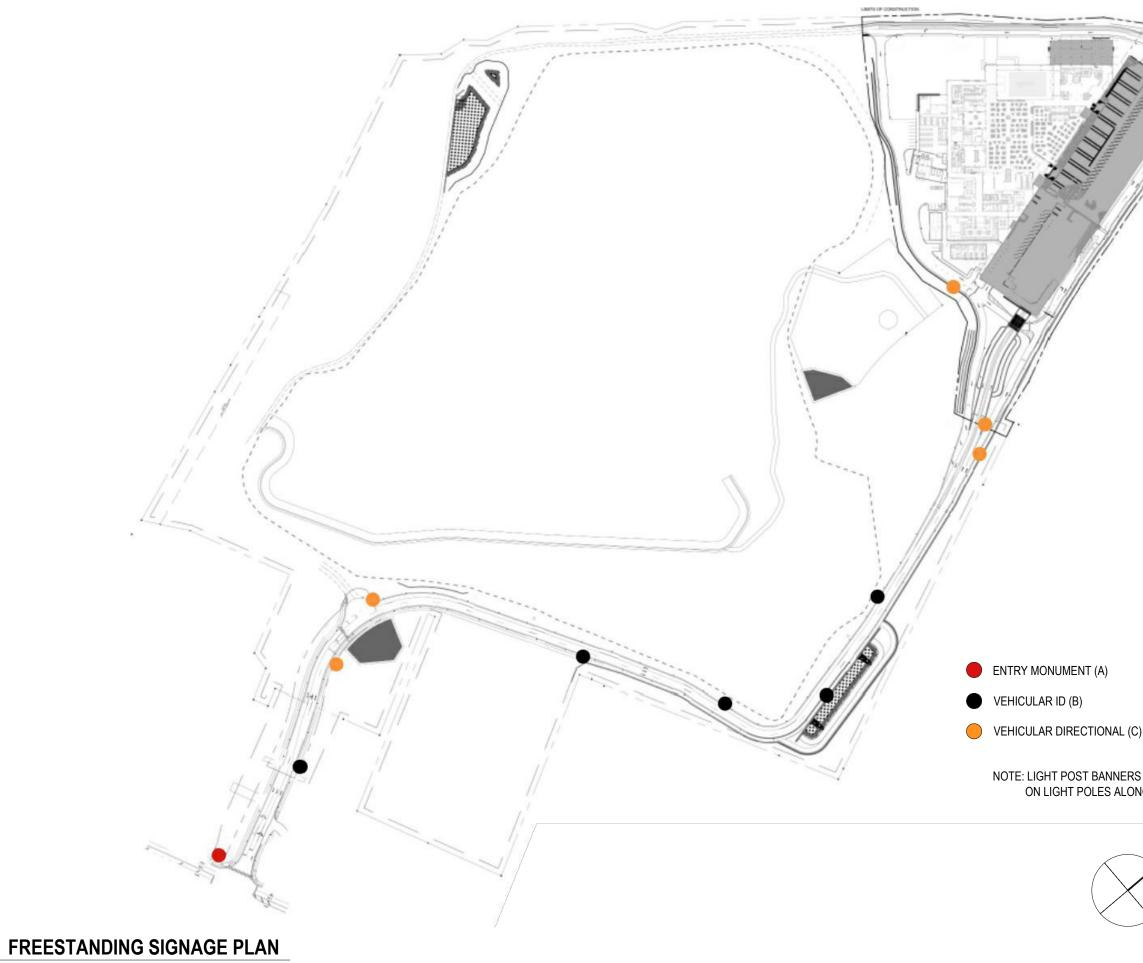
Derrick R. Wood, Mayor

Attest:

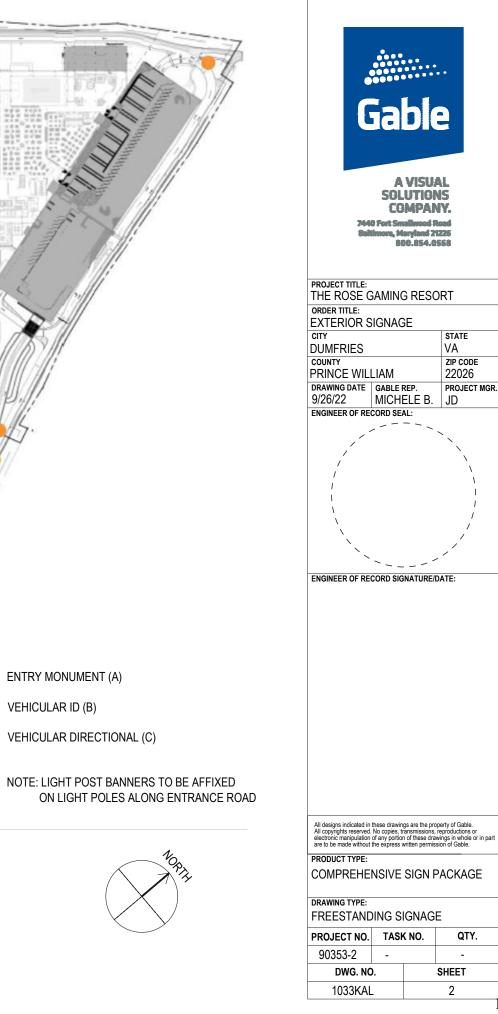
Tangi Hill , Town Clerk

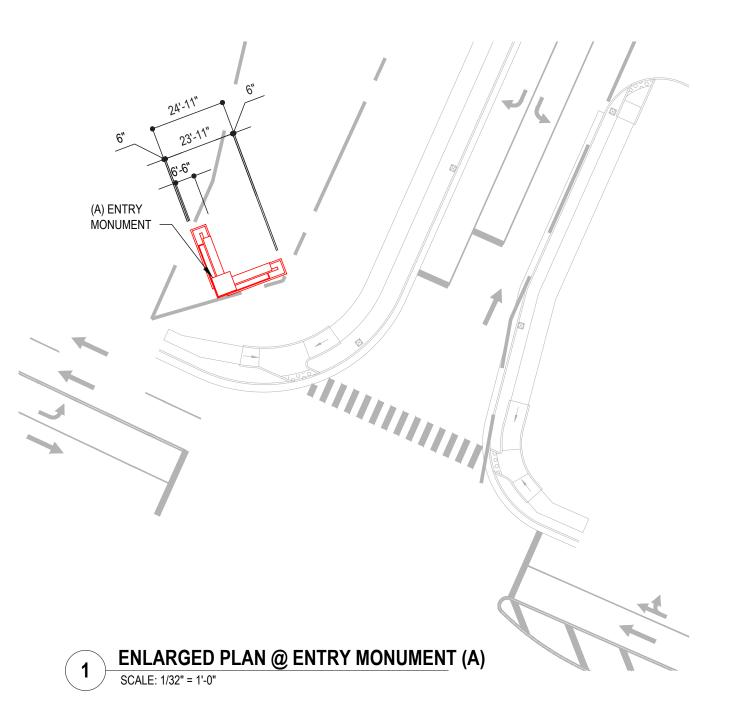
| | | 1 | DRAWIN | IG INDEX |
|----------------------------------|--------------|-------------------------------------|--------|---|
| | | | SHEET | DESCRIPTION |
| | | | 1 | COVER SHEET & DRAWING INDE> |
| | | | 2 | FREESTANDING SIGNAGE PLAN |
| | | THE ROSE GAMING RESORT | 3 | FREESTANDING SIGNAGE ENLAR |
| S ROSE GAMING RESOF | | | 4 | ENTRY MONUMENT (A) |
| | 1 | COMPREHENSIVE SIGN PACKAGE | 5 | VEHICULAR ID (B) |
| | | | 6 | VEHICULAR DIRECTIONAL (C) |
| GAMING RESOF | RT | PROJECT # 90353-2 | 7 | LIGHT POST BANNERS (D) |
| | | | 8 | BUILDING MOUNTED SIGNAGE PL HOTEL OVERALL ELEVATIONS |
| | | PROJECT / SITE ADDRESS: | 10 | ROSE LOGO & STEM (E) |
| | | - | 11 | THE ROSE LOGO (F) |
| | | DUMFRIES, VA, 22026 | 12 | GARAGE OVERALL ELEVATIONS (|
| | | | 13 | ROSE NAME (G) |
| | | ISSUED DATE: 09.26.22 CSP SUBMITTAL | 14 | ROSE ICON (H) |
| | | | 15 | ENTRY GARAGE (I) |
| | | | 16 | GARAGE OVERALL ELEVATIONS (|
| | NOT TO SCALE | PROJECT PHOTO | 17 | GARAGE OVERALL ELEVATIONS (|
| | | | 18 | VIP ENTRY (J) |
| 95 | | | 19 | ENTRY ARCH (K) |
| | D. Part | | 20 | LED DISPLAY (L) |
| PROJECT | - Allesia | | 21 | SIGNAGE MATRIX SIGNAGE MATRIX |
| | | | | |
| DEPARTMENT APPROVALS / BOL STAMP | | CONSULTANTS | | |
| | | | | |
| | | | | |
| | | | | |
| | | | | |
| | | | | |
| | | | | |
| | | | | |
| | | | | |
| | | | | |
| | | | | |
| | | | | |
| | | | | |
| | | | | |
| | | | | |
| | | | | |
| | | | | |


| | | | | | _ |
|---------------|---|---------------|------------------------|---------------------------------------|-----|
| | | | | | |
| | | | | | |
| NDEX | | | | | |
| AN | | | | •• | |
| VLARGED PLANS | | | | | |
| | | | bl | a | |
| | | • | <u>D</u> | 5 | |
| | | | | | |
|) | | | | | |
| | | | VISU | A 1 | |
| GE PLAN | | | UTIO | | |
| IS | | CO | MPA | YY. | |
| | | | allwood I aryland 2 | | |
| | CONC | | 0.854.0 | | |
| ONS (NORTH) | | | | | |
| | | | | | |
| | PROJECT TITLE: THE ROSE G | AMIN | GRESO | ORT | |
| | ORDER TITLE: | | | | |
| DNS (SOUTH) | EXTERIOR S | IGNAC | θE | 07.175 | |
| DNS (EAST) | DUMFRIES | | | STATE VA | |
| | COUNTY | | | ZIP CODE | _ |
| | PRINCE WILL | | | 22026 | |
| | DRAWING DATE 9/26/22 | GABLE I | REP. ELE B. | PROJECT MG | R. |
| | ENGINEER OF REC | | | 50 | |
| | | | | < | |
| | | | | \mathbf{x} | |
| | 1 | | | Ν, | |
| | | | | , | |
| | | | | 1 | |
| | 1 | | | 1 | |
| | | | | ,/ | |
| | × 、 | | | / | |
| | ` | · | | · · · · · · · · · · · · · · · · · · · | |
| | ENGINEER OF REC | CORD SIG | NATURE/ | DATE: | _ |
| | | | | | |
| | | | | | |
| | | | | | |
| | | | | | |
| | | | | | |
| | | | | | |
| | | | | | |
| | | | | | |
| | | | | | |
| | | | | | |
| | | | | | |
| | | | | | |
| | | | | | |
| | All desires indicated in (| | | | |
| | All designs indicated in All copyrights reserved. electronic manipulation | No copies, tr | ransmissions. | reproductions or | art |
| | electronic manipulation are to be made without i PRODUCT TYPE: | the express v | written permis | sion of Gable. | |
| | COMPREHEI | | SIGN | | |
| | | JUIVE | JUNI | NONAOL | |
| | DRAWING TYPE: | | | | _ |
| | COVER SHE | ET | | | |
| | PROJECT NO. | TAS | (NO. | QTY. | _ |
| | 90353-2 | - | | | _ |
| | DWG. NO | | | SHEET | _ |
| | 1033KAL | | | 1 | |



SCALE: N.T.S.







ENTRY MONUMENT SIGN INTERNAL ILLUMINATION - V SHAPED (2 SIDES)

ARCHITECTURAL MATERIALS:

FINISHES:

(P-01) WHITE, SATIN FINISH

M-01 GLEN-GERY - OLD RICHMOND

DATA REQUIREMENTS

ELECTRIC CONDUIT:

1" Ø PVC CONDUIT BY E.C.

NOTE: SEE SIGN SCHEDULE FOR POWER AND

P-04 SILVER, MATTHEWS BRUSH ALUMINUM, SATIN FINISH



MED. GREY - TO MATCH PMS 422C TEXTURED FINISH (P-15)



P-21

P-19 LT. BEIGE - TO MATCH SW 7002 DOWNY **TEXTURED FINISH**

> PPG CORAFLON PCNT28212 ANTIQUE BRONZE SATIN FINISH

> > 1

SCALE: 1/4" = 1' - 0"

DATA CONDUIT: CONDUIT, DATA FEED & DATA FEED CONTINUITY TESTING BY E.C. OR LOW VOLTAGE CONTRACTOR (TERMINATION OF DATA FEED & CONNECTION TO LED DISPLAY EQUIP. BY SIGN CONTRACTOR)









A VISUAL SOLUTIONS COMPANY,

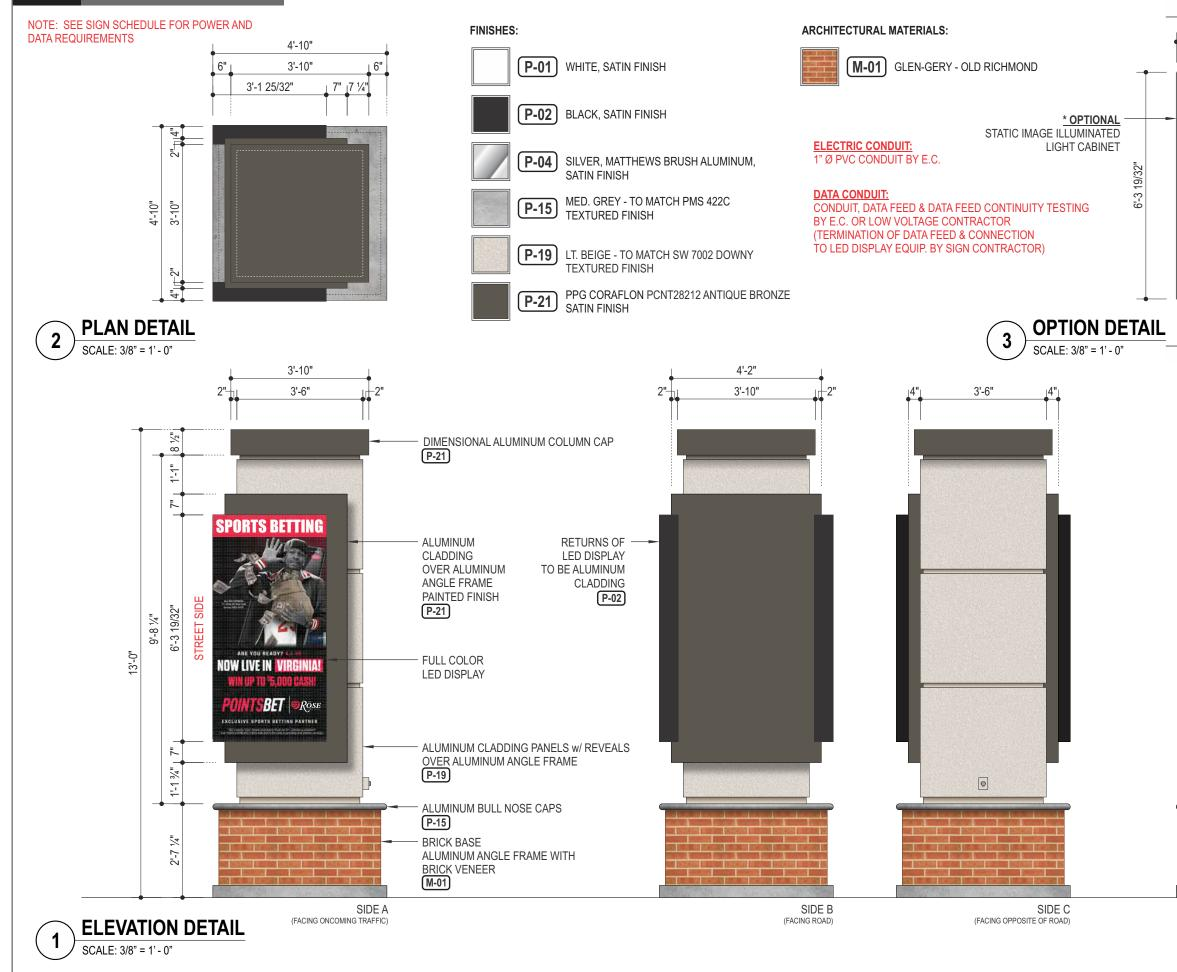
7440 Fort Smallwood Road Baltimore, Maryland 21226 800.854.0568

PROJECT TITLE: THE ROSE GAMING RESORT ORDER TITLE: EXTERIOR SIGNAGE CITY COUNTY PRINCE WILLIAM DUMFRIES STATE CODE ZIP VA 22026 DRAWING DATE GABLE REP PROJECT MGR. 09/26/22 MICHELE B. JD ENGINEER OF RECORD SEAL: ENGINEER OF RECORD SIGNATURE/DATE: REVISION HISTORY NO. DATE PREV DRWG DESCRIPTION All designs indicated in these drawings are the property of Gable. All copyrights reserved. No copies, transmissions, reproductions or electronic manipulation of any portion of these drawings in whole or in par are to be made without the express written permission of Gable. PRODUCT TYPE: A: ENTRY MONUMENT SIGN DRAWING TYPE: FREESTANDING SIGNAGE PROJECT NO. TASK NO. QTY.

90353 220181 1 DWG. NO. SHEET 13172CH 4 17


B VEHICULAR ID

INTERNAL ILLUMINATION - DOUBLE SIDED



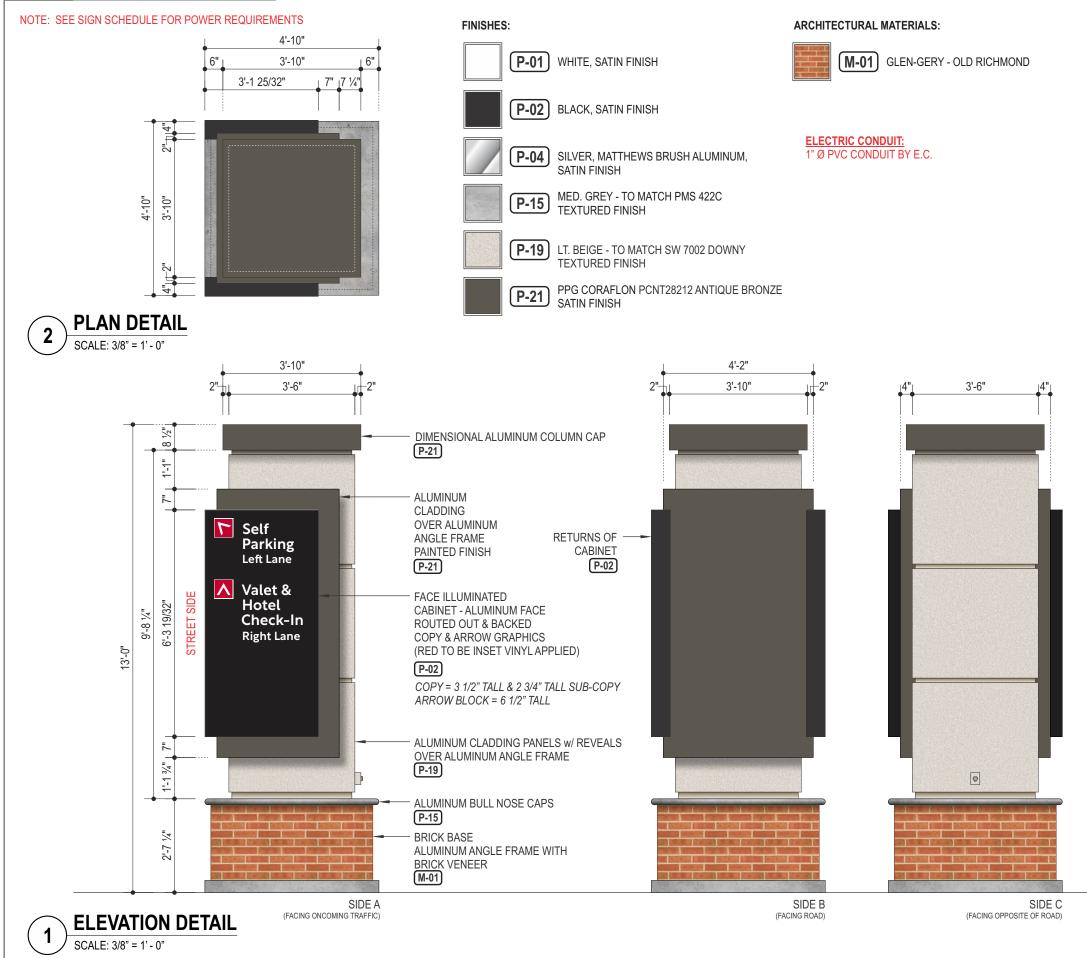






PRODUCT TYPE: B: VEHICULAR DIRECTIONAL ID

| DRAWING TYPE: | | | | | | | |
|----------------------|-----|------|-------|-------|--|--|--|
| FREESTANDING SIGNAGE | | | | | | | |
| PROJECT NO. | TAS | (NO. | Q | TY. | | | |
| 90353 | 220 | 181 | SEE F | PLANS | | | |
| DWG. NO | • | | SHEET | | | | |
| 13173CI | | 5 | 10 | | | | |
| 18 | | | | | | | |



MESSAGE WILL VARY BASED ON SIGN LOCATION



A VISUAL SOLUTIONS COMPANY.

7440 Fort Smallwood Road Baltimore, Maryland 21226 800.854.0568

PROJECT TITLE: THE ROSE GAMING RESORT ORDER TITLE: EXTERIOR SIGNAGE CITY COUNTY PRINCE WILLIAM DUMFRIES STATE CODE ZIP VA 22026 DRAWING DATE GABLE REP PROJECT MGR. 09/26/22 MICHELE B. JD ENGINEER OF RECORD SEAL: ENGINEER OF RECORD SIGNATURE/DATE: REVISION HISTORY NO. DATE PREV DRWG DESCRIPTION All designs indicated in these drawings are the property of Gable. All copyrights reserved. No copies, transmissions, reproductions or electronic manipulation of any portion of these drawings in whole or in par are to be made without the express written permission of Gable. PRODUCT TYPE: C: VEHICULAR DIRECTIONAL DRAWING TYPE: FREESTANDING SIGNAGE PROJECT NO. TASK NO. QTY. 90353 220181 SEE PLANS

DWG. NO.

13174CH

SHEET

6

19

NOTE: ON LOCATIONS WHERE THERE ISN'T DIRECTIONAL COPY ON "<u>SIDE D</u>" - <u>SIDE D</u> WILL BE NON-ILLUMINATED

& WILL RECEIVE A MASKED & PAINTED "SILHOUETTE" ROSE LOGO ONTO THE ALUMINUM FACE - AS SHOWN - 90% OF (P-02)



GENERAL NOTES:

ILLUMINATED: NO

S/F OR D/F: D/F EXACT INSTALL LOCATION TO BE COORDINATED WITH G.C.

NOTES:

BANNER:


16OZ D/F VINYL BANNER W/ SEWN POLE POCKETS @ TOP & BOTTOM. ALL GRAPHICS & BACKGROUND TO BE DIGITALLY PRINTED DIRECTLY TO VINYL BANNER. BANNER TO SLIDE OVER HORIZONTAL RODS & ZIP TIED TO MOUNTING BRACKETS VIA GROMMET HOLES ON BANNER NEAR SIDE TO LIGHT POLE.

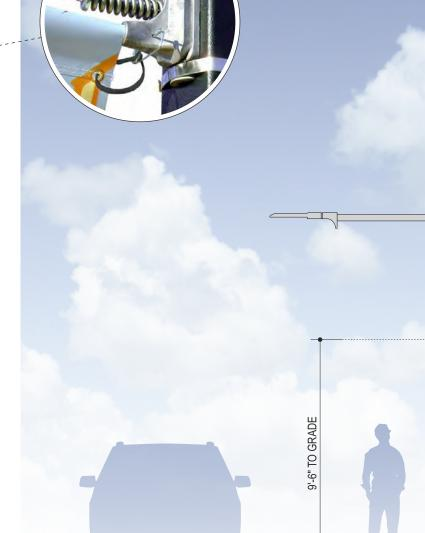
2 MOUNTING BRACKET:

ASHBY® BANNER SYSTEM "BANNER-SPRING" (2 PER BANNER) BANNER-SPRING IS A POST-MOUNTED HEAVY DUTY BANNER MOUNT SYSTEM THAT UTILIZES A TWO-PART, CAST ALUMINUM BRACKET JOINED WITH A STEEL SPRING TO ALLOW THE POLES TO MOVE INDEPENDENTLY WITHOUT THE FIXED PART LEAVING THE MOUNTING SURFACE. THE SPRING LOADED CONSTRUCTION REDUCES WIND LOAD ON THE BANNER BY UP TO 88% VS. A NON SPRING-LOADED SYSTEM.

3 LIGHT POST:

EXISTING LIGHT POST BY CLIENT



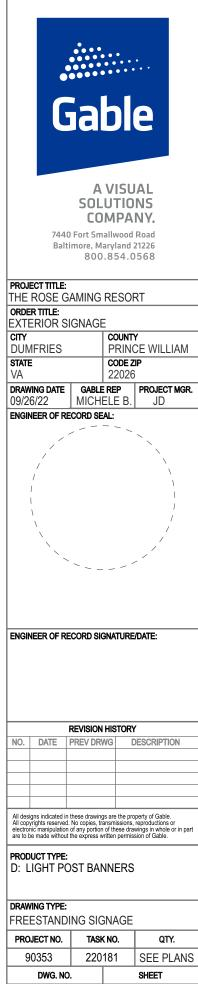


TYPICAL ELEVATION VIEW

SCALE: 1/4" = 1' - 0"

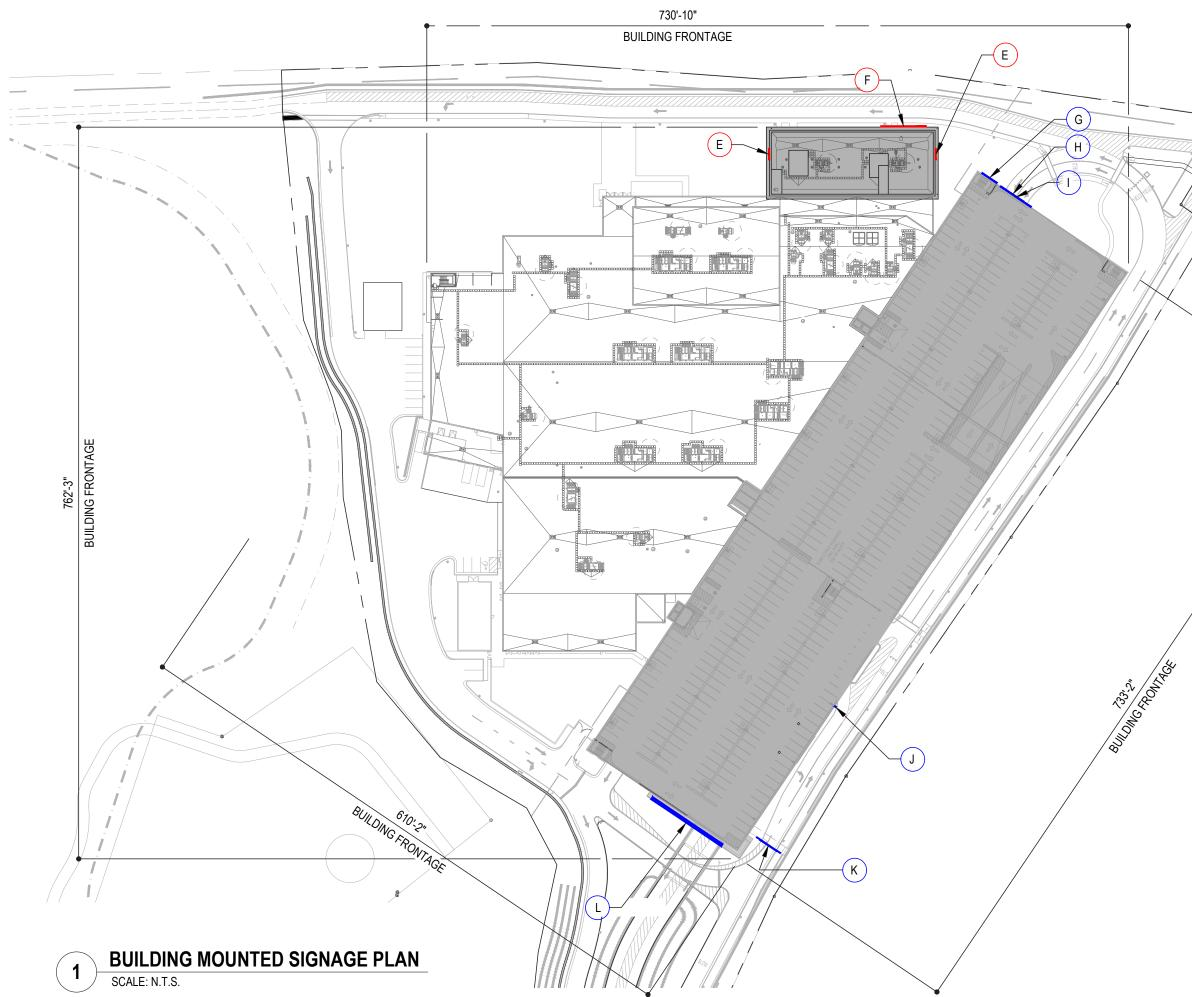
2

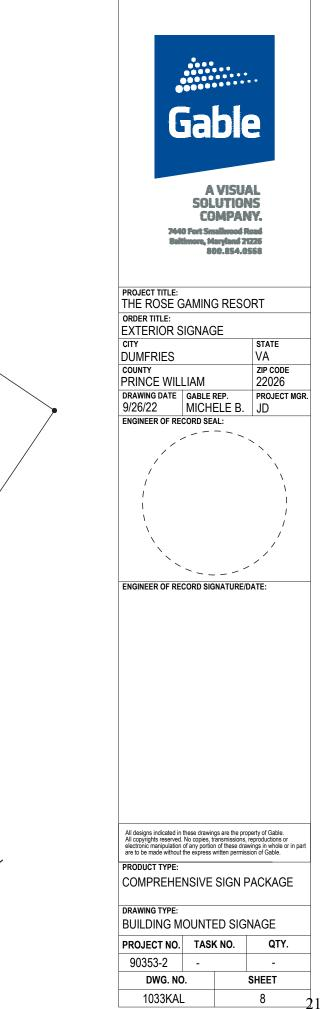


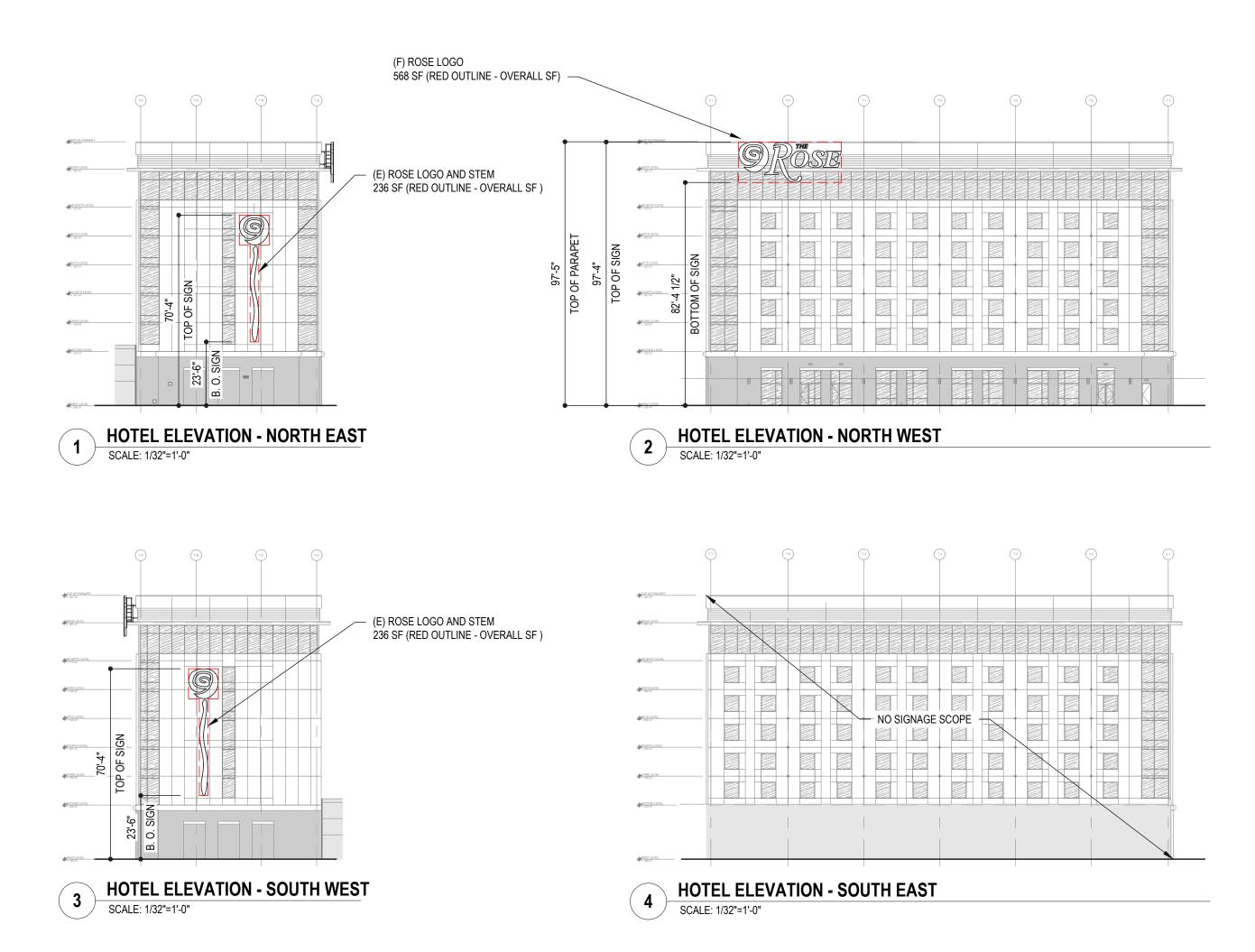



7

13175CH











ILLUMINATED: YES S/F OR D/F: S/F EXACT INSTALL LOCATION TO BE COORDINATED WITH G.C. ELECTRIC TO BE PROVIDED BY CLIENTS E.C.

NOTES: 2 LOCATIONS

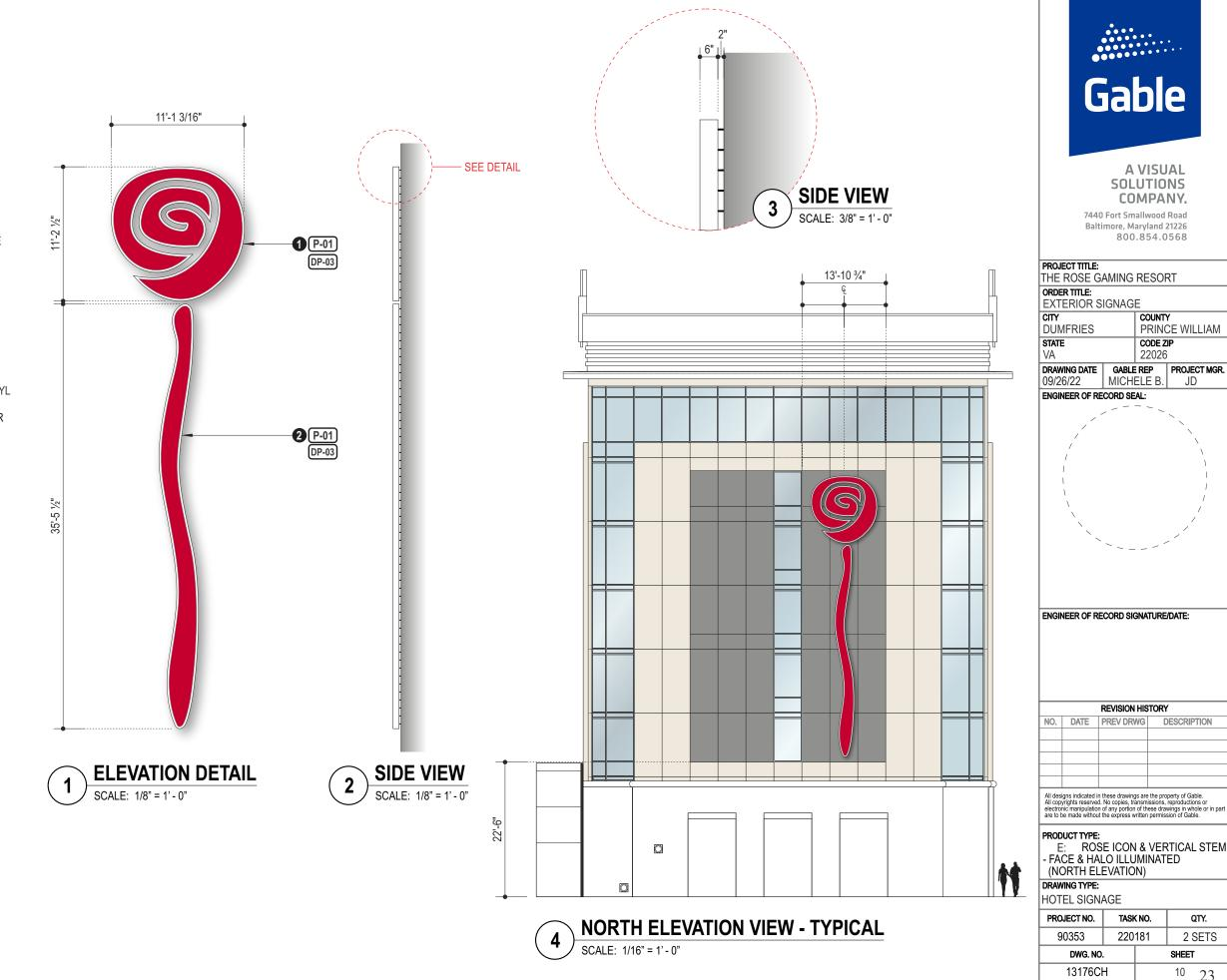
FACE & HALO ILLUMINATED CHANNEL LOGO:

FABRICATED 6" DEEP ALUMINUM CHANNEL LOGO w/an ALUMINUM RETAINING MOLDING. RETURNS & RETAINING MOLDING TO ALL BE ALUMINUM w/a PAINTED FINISH. FACES TO BE 3M PANAGRAPHICS III TRANS WHITE FLEX FACE w/ RED VINYL OVERLAY. BACKS TO BE CLEAR POLYCARBONATE w/a DIFFUSER VINYL OVERLAY. INTERNAL ILLUMINATION TO BE WHITE LED'S FOR THE FACES & WHITE LED'S FOR THE BACKS. INTERIOR OF LOGO TO HAVE A FALSE BACK TO SEPARATE THE TWO LIGHT SOURCES. LOGO IS SELF CONTAINED w/POWER SUPPLIES & DISCONNECT SWITCH. LOGO TO BE MOUNTED TO EXISTING BUILDING FACADE. LOGO TO BE SPACED OFF FACADE 2".

2 FACE & HALO ILLUMINATED CHANNEL STEM:

FABRICATED 6" DEEP ALUMINUM CHANNEL STEM w/an ALUMINUM RETAINING MOLDING. RETURNS & RETAINING MOLDING TO ALL BE ALUMINUM w/a PAINTED FINISH. FACES TO BE 3M PANAGRAPHICS III TRANS WHITE FLEX FACE w/ RED VINYL OVERLAY. BACKS TO BE CLEAR POLYCARBONATE w/a DIFFUSER VINYL OVERLAY. INTERNAL ILLUMINATION TO BE WHITE LED'S FOR THE FACES & WHITE LED'S FOR THE BACKS. STEM IS SELF CONTAINED w/POWER SUPPLIES & DISCONNECT SWITCH. STEM TO BE MOUNTED TO EXISTING BUILDING FACADE. STEM TO BE SPACED OFF FACADE 2".

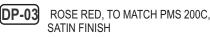
SIGN WEIGHT APROX. 1600LBS. - SIGN = 236 SQ. FT. OF COVERAGE



FINISH SPECIFICATIONS:



P-01 SATIN WHITE



GENERAL NOTES:

ILLUMINATED: YES S/F OR D/F: S/F EXACT INSTALL LOCATION TO BE COORDINATED WITH G.C. ELECTRIC TO BE PROVIDED BY CLIENTS E.C.

NOTES: 1 LOCATION

1 FACE ILLUMINATED CHANNEL LETTERS & LOGO:

FABRICATED 6" DEEP ALUMINUM CHANNEL LETTERS & LOGO w/an ALUMINUM RETAINING MOLDING. BACKS, RETURNS, & RETAINING MOLDING TO ALL BE ALUMINUM w/a PAINTED FINISH. FACES TO BE RED POLYCARBONATE. INTERNAL ILLUMINATION TO BE RED LED'S. LETTERS ARE SELF CONTAINED w/POWER SUPPLIES & DISCONNECT SWITCHES. LETTERS & LOGO ARE MOUNTED TO EXISTING BUILDING FACADE. TOP HALF OF CHANNEL LOGO TO BE MOUNTED TO A FABRICATED STEEL SUPPORTING STRUCTURE.

2 SUPPORT STRUCTURE:

FABRICATED STEEL TUBE GRID. PAINTED FINISH. ANCHOR TO EXISTING BUILDING PARAPET WALL. - 4" x 6" STEEL TUBE (VERTICALS) - 4" x 4" STEEL TUBE (HORIZONTALS)

3 SUB-FRAME STRUCTURE:

L 3" x 3" ALUMINUM ANGLE. PAINTED FINISH. BOLTED CONNECTIONS TO STEEL SUPPORTING STRUCTURE.

SIGN WEIGHT APROX. = 2.770 LBS. SUB FRAME WEIGHT APPROX. = 280 LBS. TOTAL WEIGHT (SIGN & SUB FRAME) APPROX. = 3.050 LBS SIGN = 5860 SQ. FT. OF COVERAGE

NOTE: APPROX. WEIGHTS DO NOT INCLUDE SUPPORT STRUCTURE AS THIS WILL BE ENGINEERED AND PROVIDED BY THE CLIENT.






P-01 SATIN WHITE




ALCOA COLORWELD 500 **P-20** ARCHITECTURAL FINISH FRISCO WHITE, SATIN FINISH



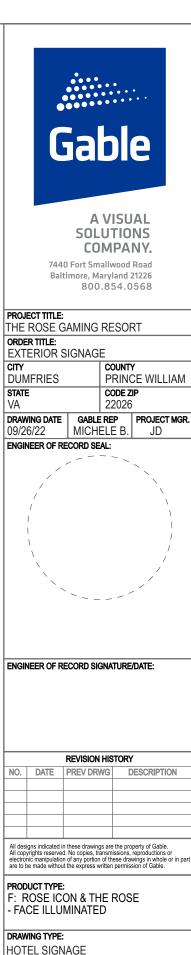
ROSE RED, TO MATCH PMS 200C, SATIN FINISH





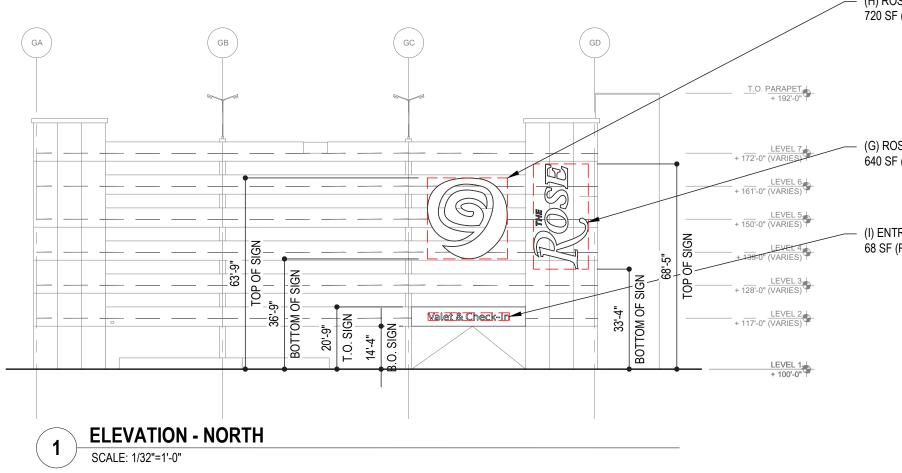






| HOTEL SIGNAGE | | | | | | | |
|---------------|----------|-----|-------|----|--|--|--|
| PROJECT NO. | TASK NO. | | ଦୀ | Υ. | | | |
| 90353 | 220 | 181 | 1 | | | | |
| DWG. NO. | | | SHEET | | | | |
| 13177CI | | 11 | 24 | | | | |
| | | | | | | | |


P-01 [DP-03]



(H) ROSE ICON 720 SF (RED OUTLINE - OVERALL SF)

(G) ROSE NAME 640 SF (RED OUTLINE - OVERALL SF)

(I) ENTRY GARAGE 68 SF (RED OUTLINE - OVERALL SF)



ROSE NAME G

INTERNAL ILLUMINATION

GENERAL NOTES:


ILLUMINATED: YES S/F OR D/F: S/F EXACT INSTALL LOCATION TO BE COORDINATED WITH G.C. ELECTRIC TO BE PROVIDED BY CLIENTS E.C.

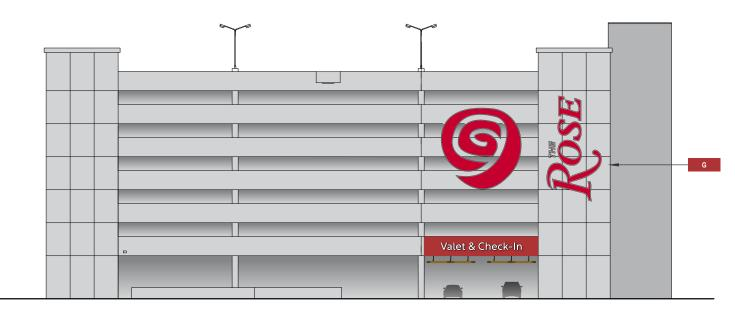
NOTES:

1 FACE ILLUMINATED CHANNEL LETTERS:

FABRICATED 6" DEEP ALUMINUM CHANNEL LETTERS & w/an ALUMINUM RETAINING MOLDING. BACKS, RETURNS, & RETAINING MOLDING TO ALL BE ALUMINUM w/a PAINTED FINISH. FACES TO BE FACE TO BE TRANS. WHITE FLEX FACE w/RED VINYL OVERLAY. INTERNAL ILLUMINATION TO BE WHITE LED'S. LETTERS ARE SELF CONTAINED w/POWER SUPPLIES & DISCONNECT SWITCHES. LETTERS ARE MOUNTED TO EXISTING PARKING STRUCTURE FACADE.

CHANNEL LETTER WEIGHT APROX. = 1960 LBS. - SIGN = 640 SQ, FT, OF COVERAGE







FINISH SPECIFICATIONS:





A VISUAL SOLUTIONS COMPANY,

7440 Fort Smallwood Road Baltimore, Maryland 21226 800.854.0568

PROJECT TITLE: THE ROSE GAMING RESORT ORDER TITLE: EXTERIOR SIGNAGE CITY COUNTY PRINCE WILLIAM DUMFRIES STATE CODE ZIP VA 22026 DRAWING DATE GABLE REP PROJECT MGR. 09/26/22 MICHELE B. JD ENGINEER OF RECORD SEAL: ENGINEER OF RECORD SIGNATURE/DATE: REVISION HISTORY NO. DATE PREV DRWG DESCRIPTION All designs indicated in these drawings are the property of Gable. All copyrights reserved. No copies, transmissions, reproductions or electronic manipulation of any portion of these drawings in whole or in part are to be made without the express written permission of Gable. PRODUCT TYPE: G: THE ROSE ID - FACE ILLUMINATED CHANNEL LETTERS DRAWING TYPE: GARAGE SIGNAGE PROJECT NO. TASK NO. QTY. 90353 220181 1 SET DWG. NO. SHEET 13178CH 26

13



GENERAL NOTES:

ILLUMINATED: YES S/F OR D/F: S/F EXACT INSTALL LOCATION TO BE COORDINATED WITH G.C. ELECTRIC TO BE PROVIDED BY CLIENTS E.C.

NOTES:

1 FACE ILLUMINATED CHANNEL LOGO:

FABRICATED 6" DEEP ALUMINUM CHANNEL LOGO. FACE TO BE TRANS. WHITE FLEX FACE w/RED VINYL OVERLAY w/ EXTRUDED ALUMINUM BLEED FRAME BODY RETURNS. RETURNS & BACK TO HAVE A PAINTED FINISH. INTERNAL ILLUMINATION TO BE WHITE LED'S. LOGO TO BE SELF CONTAINED w/POWER SUPPLIES & DISCONNECT SWITCH. MOUNTED TO EXISTING BUILDING FACADE.

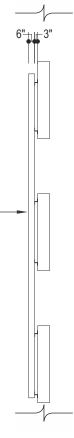
CHANNEL LETTER WEIGHT APROX. = 4587 LBS. - SIGN = 720 SQ. FT. OF COVERAGE



26'-8"



FINISH SPECIFICATIONS:

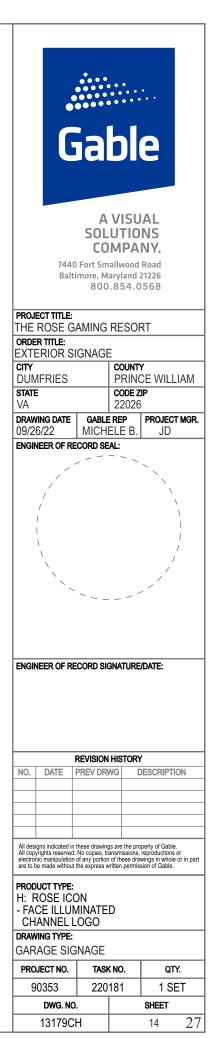


(P-01)-

2



SCALE: 1/8" = 1' - 0"



GENERAL NOTES:

ILLUMINATED: YES

S/F OR D/F: S/F EXACT INSTALL LOCATION TO BE COORDINATED WITH G.C. ELECTRIC TO BE PROVIDED BY CLIENTS E.C.

NOTES:

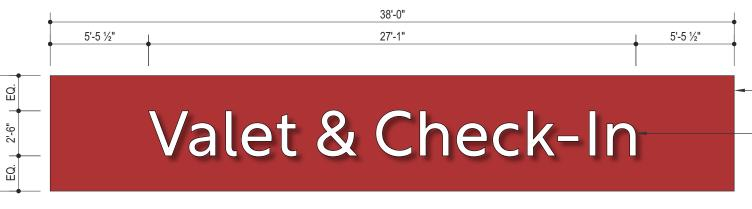
1 FACE ILLUMINATED CHANNEL LETTERS:

FABRICATED 5" DEEP ALUMINUM CHANNEL LETTERS. FACE TO BE TRANS. WHITE POLYCARBONATE W/ WHITE VINYL TRIM CAP. RETURNS & BACKS TO BE ALUMINUM. RETURNS TO HAVE A PAINTED FINISH. INTERNAL ILLUMINATION TO BE WHITE LED'S. POWER SUPPLIES & DISCONNECT SWITCH MOUNTED REMOTELY. MOUNTED TO EXISTING GARAGE FACADE.

2 BACKER PANEL:

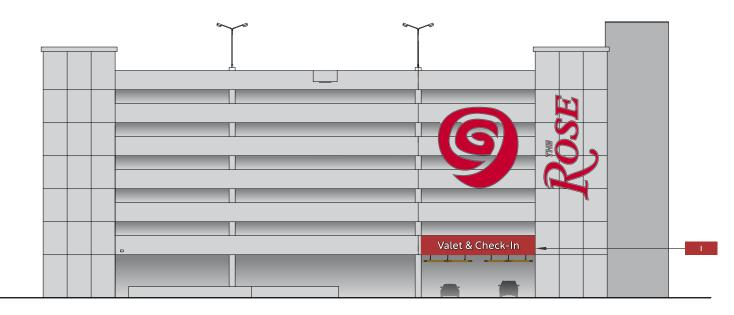
FAB'D 2" DEEP ALUMINUM CABINET. FACE TO BE ACM PANELS w/a PAINTED FINISH. FRAME TO BE 2" ALUM. TUBE. MOUNTED FLUSH TO EXTERIOR GARAGE FACADE.

CHANNEL LETTER WEIGHT APROX. = 205 LBS. BACKER PANEL WEIGHT APPROX. = 464 LBS. TOTAL WEIGHT (CL'S & BACKER PANEL) APPROX. = 669 LBS - SIGN = 68 SQ. FT. OF COVERAGE






6'-5"



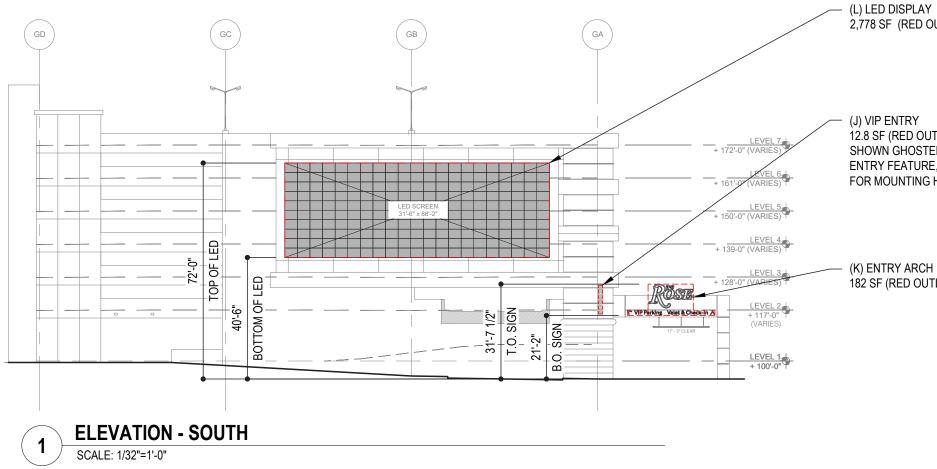
FINISH SPECIFICATIONS:



P-03 ROSE RED, TO MATCH PMS 200C, SATIN FINISH

3 NORTH ELEVATION VIEW - GARAGE SCALE: 1/32" = 1' - 0"


| | | | | | • | |
|--|------------------------|--|---|---|--|----------------------------|
| | | | 2- | h | | |
| | | | Jd | UI | E | |
| SOLUTIONS COMPANY. 2 SIDE VIEW SCALE: 3/16' = 11-0' SCALE: 3/1 | 5" | | | | | |
| PD3 Pd40 Fort Smallwood Road Battimer, Maryland 21226 S00.854.0568 PD4 Pd1 PD3 SIDE VIEW SCALE: 3/16" = 11-0" PD3 SIDE VIEW SCALE: 3/16" PD3 SIDE VIEW SCALE | | | SOL | UTIO | NS | |
| Project TILE: THE ROSE GAMING RESORT ODORY ODOR TITLE: THE ROSE GAMING RESORT ODORY DUMFRIES PRIVICE WILLIAM STALE: 3/16" = 11-0" PRIVICE TITLE: THE ROSE GAMING RESORT ODORY DUMFRIES PRIVICE | 2 P-03 | | 40 Fort Sm Itimore, M | allwood aryland | Road 21226 | |
| THE ROSE GAMING RESORT ORDER TIME: STATE COORT TIME: SCALE: 3/16" = 11-0" PRIVING DATE ORDER TIME: ORDER TIME: PRIVING DATE ORDER TIME: ODOE ZIP VA COORT ZIP VA | 1 P-01 | PROJECT TITL | | .854.0 |)568 | |
| SIDE VIEW SCALE: 3/16" = 11-0" Image: State of the state | | THE ROSE ORDER TITLE: | GAMING | | RT | |
| YA 2026 DRAWING DATE ABLE REP PROJECT MOR. JD/26/22 DROWINE OF RECORD SEAL: JD ENGINEER OF RECORD SEAL: ID ID ENGINEER OF RECORD SEAL: ID ID ENGINEER OF RECORD SEAL: ID ID ID ENGINEER OF RECORD SEAL: ID ID ID ID ID ENGINEER OF RECORD SIGNATURE/DATE: ID ID ID ID ID ID ID DATE ID ID ID ID CARAGE ENTRY FACE ILLUMINATED ID ID GARAGE ENTRY FACE ILLUMINATED ID ID GARAGE SIGNAGE ID ID ID ID DNG. NO. SHEET 28 | | CITY | | COUNT | | IAM |
| SCALE: 3/16 E1 - J ENGINEER OF RECORD SEAL: | | VA | | 22026 | <u> </u> | |
| REVISION HISTORY NO. DATE PREV DRWG DESCRIPTION All designs indicated in these drawings are the property of Gable. All designs indicated in these drawings are the property of Gable. All designs indicated in these drawings are the property of Gable. All designs indicated in these drawings are the property of Gable. All designs indicated in these drawings are the property of Gable. All designs indicated in these drawings are the property of Gable. All copyrights reserved. No copies. transmissions, reproductions or electronic manipulation of arwayings in whole or in part are to be made without the express written permission of Gable. PRODUCT TYPE: I: GARAGE ENTRY I: GARAGE ENTRY - FACE ILLUMINATED CHANNEL LETTERS DRAWING TYPE: GARAGE SIGNAGE PROJECT NO. TASK NO. QTY. 90353 220181 1 SET DWG. NO. SHEET 28 | SCALE: 3/16" = 1' - 0" | 09/26/22 | MICH | ELE B. | | I MGR. |
| REVISION HISTORY NO. DATE PREV DRWG DESCRIPTION All designs indicated in these drawings are the property of Gable. All designs indicated in these drawings are the property of Gable. All designs indicated in these drawings are the property of Gable. All designs indicated in these drawings are the property of Gable. All designs indicated in these drawings are the property of Gable. All designs indicated in these drawings are the property of Gable. All copyrights reserved. No copies. transmissions, reproductions or electronic manipulation of arwayings in whole or in part are to be made without the express written permission of Gable. PRODUCT TYPE: I: GARAGE ENTRY I: GARAGE ENTRY - FACE ILLUMINATED CHANNEL LETTERS DRAWING TYPE: GARAGE SIGNAGE PROJECT NO. TASK NO. QTY. 90353 220181 1 SET DWG. NO. SHEET 28 | | | , | \ | ``\ | |
| REVISION HISTORY NO. DATE PREV DRWG DESCRIPTION All designs indicated in these drawings are the property of Gable. All designs indicated in these drawings are the property of Gable. All designs indicated in these drawings are the property of Gable. All designs indicated in these drawings are the property of Gable. All designs indicated in these drawings are the property of Gable. All designs indicated in these drawings are the property of Gable. All copyrights reserved. No copies. transmissions, reproductions or electronic manipulation of arwayings in whole or in part are to be made without the express written permission of Gable. PRODUCT TYPE: I: GARAGE ENTRY I: GARAGE ENTRY - FACE ILLUMINATED CHANNEL LETTERS DRAWING TYPE: GARAGE SIGNAGE PROJECT NO. TASK NO. QTY. 90353 220181 1 SET DWG. NO. SHEET 28 | | | | | Υ. | \ \ |
| REVISION HISTORY NO. DATE PREV DRWG DESCRIPTION All designs indicated in these drawings are the property of Gable. All designs indicated in these drawings are the property of Gable. All designs indicated in these drawings are the property of Gable. All designs indicated in these drawings are the property of Gable. All designs indicated in these drawings are the property of Gable. All designs indicated in these drawings are the property of Gable. All copyrights reserved. No copies. transmissions, reproductions or electronic manipulation of arwayings in whole or in part are to be made without the express written permission of Gable. PRODUCT TYPE: I: GARAGE ENTRY I: GARAGE ENTRY - FACE ILLUMINATED CHANNEL LETTERS DRAWING TYPE: GARAGE SIGNAGE PROJECT NO. TASK NO. QTY. 90353 220181 1 SET DWG. NO. SHEET 28 | | | | | | 1 |
| REVISION HISTORY NO. DATE PREV DRWG DESCRIPTION All designs indicated in these drawings are the property of Gable. All designs indicated in these drawings are the property of Gable. All designs indicated in these drawings are the property of Gable. All designs indicated in these drawings are the property of Gable. All designs indicated in these drawings are the property of Gable. All designs indicated in these drawings are the property of Gable. All copyrights reserved. No copies. transmissions, reproductions or electronic manipulation of arwayings in whole or in part are to be made without the express written permission of Gable. PRODUCT TYPE: I: GARAGE ENTRY I: GARAGE ENTRY - FACE ILLUMINATED CHANNEL LETTERS DRAWING TYPE: GARAGE SIGNAGE PROJECT NO. TASK NO. QTY. 90353 220181 1 SET DWG. NO. SHEET 28 | | | | | , ' | , |
| REVISION HISTORY NO. DATE PREV DRWG DESCRIPTION All designs indicated in these drawings are the property of Gable. All designs indicated in these drawings are the property of Gable. All designs indicated in these drawings are the property of Gable. All designs indicated in these drawings are the property of Gable. All designs indicated in these drawings are the property of Gable. All designs indicated in these drawings are the property of Gable. All copyrights reserved. No copies, transmissions, reproductions or electronic manipulation of arwayings in whole or in part are to be made without the express written permission of Gable. PRODUCT TYPE: I: GARAGE ENTRY I: GARAGE ENTRY - FACE ILLUMINATED CHANNEL LETTERS DRAWING TYPE: GARAGE SIGNAGE PROJECT NO. TASK NO. QTY. 90353 220181 1 SET DWG. NO. SHEET 28 | | | `` | ′ | - | |
| REVISION HISTORY NO. DATE PREV DRWG DESCRIPTION All designs indicated in these drawings are the property of Gable. All designs indicated in these drawings are the property of Gable. All designs indicated in these drawings are the property of Gable. All designs indicated in these drawings are the property of Gable. All designs indicated in these drawings are the property of Gable. All designs indicated in these drawings are the property of Gable. All copyrights reserved. No copies. transmissions, reproductions or electronic manipulation of arwayings in whole or in part are to be made without the express written permission of Gable. PRODUCT TYPE: I: GARAGE ENTRY I: GARAGE ENTRY - FACE ILLUMINATED CHANNEL LETTERS DRAWING TYPE: GARAGE SIGNAGE PROJECT NO. TASK NO. QTY. 90353 220181 1 SET DWG. NO. SHEET 28 | | | | | | |
| NO. DATE PREV DRWG DESCRIPTION Image: Construction of the second of the se | | ENGINEER OF | RECORD SI | GNATURE | DATE: | |
| NO. DATE PREV DRWG DESCRIPTION Image: Construction of the second of the se | | | | | | |
| All designs indicated in these drawings are the property of Gable. All designs indicated in these drawings are the property of Gable. All designs indicated in these drawings are the property of Gable. All designs indicated in these drawings in whole or in part are to be made without the express written permission of Gable. PRODUCT TYPE: I: GARAGE ENTRY - FACE ILLUMINATED CHANNEL LETTERS DRAWING TYPE: GARAGE SIGNAGE PROJECT NO. TASK NO. QTY. 90353 220181 1 SET DWG. NO. SHEET 28 | | | REVISION | I HISTOR | <u>, </u> | |
| relections many portion of these drawings in whole or in part are without the express written permission of Gable. PRODUCT TYPE: I: GARAGE ENTRY - FACE ILLUMINATED CHANNEL LETTERS DRAWING TYPE: GARAGE SIGNAGE PROJECT NO. TASK NO. QTY. 90353 220181 1 SET DWG. NO. SHEET 28 | | NO. DATE | PREV DR | WG | DESCRIPT | ION |
| relections many portion of these drawings in whole or in part are without the express written permission of Gable. PRODUCT TYPE: I: GARAGE ENTRY - FACE ILLUMINATED CHANNEL LETTERS DRAWING TYPE: GARAGE SIGNAGE PROJECT NO. TASK NO. QTY. 90353 220181 1 SET DWG. NO. SHEET 28 | | | | | | |
| PRODUCT TYPE: I: GARAGE ENTRY - FACE ILLUMINATED CHANNEL LETTERS DRAWING TYPE: GARAGE SIGNAGE PROJECT NO. TASK NO. 90353 220181 1 SET DWG. NO. SHEET 28 | | All designs indicate All copyrights resen electronic manipulat | d in these drawin red. No copies, tr ion of any portion | gs are the pro ansmissions n of these dra | operty of Gable , reproductions wings in whole | e. ; or e or in part |
| CHANNEL LETTERS DRAWING TYPE: GARAGE SIGNAGE PROJECT NO. TASK NO. QTY. 90353 220181 1 SET DWG. NO. SHEET 28 | | PRODUCT TYP I: GARAGE | e: E ENTRY | | SIGN OF GADIE. | |
| PROJECT NO. TASK NO. QTY. 90353 220181 1 SET DWG. NO. SHEET 28 | | CHANNEL | LETTER | | | |
| 90353 220181 1 SET DWG. NO. SHEET 28 | | | | (1)0 | | |
| DWG. NO. SHEET 28 | | | | | | |
| | | | | | - | |
| | | | | | | -28- |

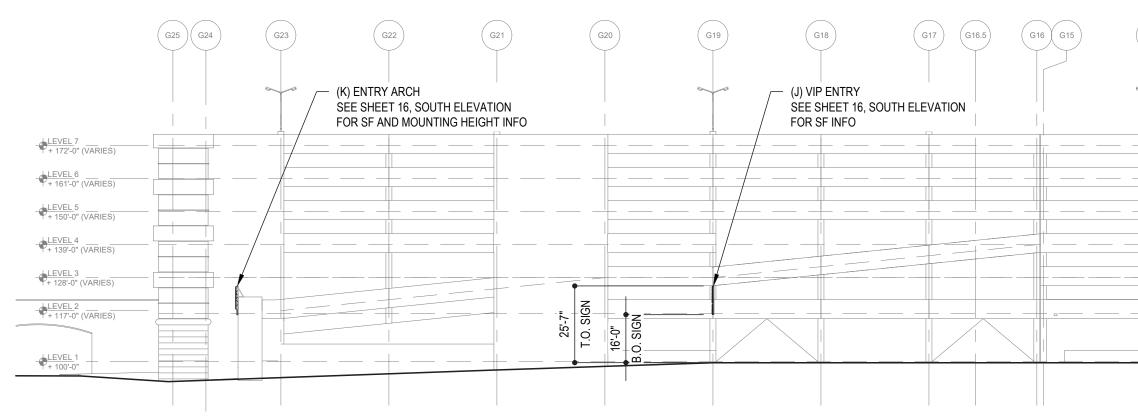


(L) LED DISPLAY 2,778 SF (RED OUTLINE - OVERALL SF)

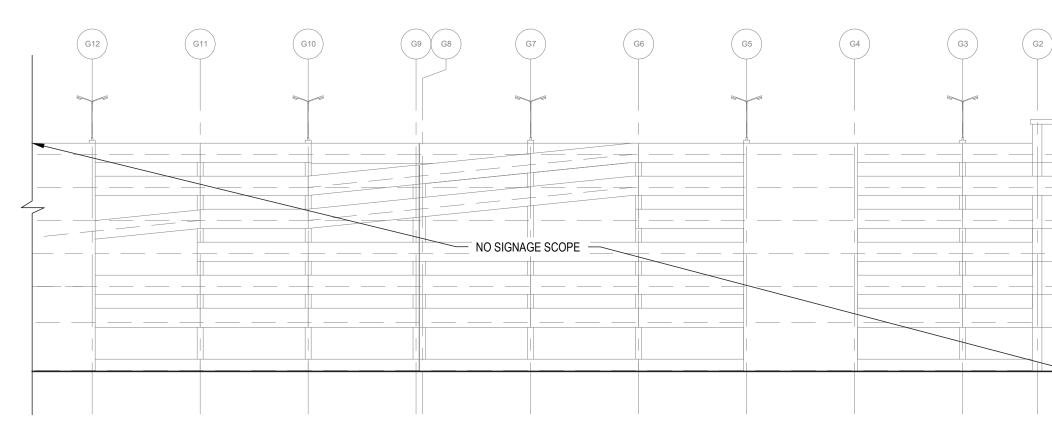
(J) VIP ENTRY 12.8 SF (RED OUTLINE - OVERALL SF) SHOWN GHOSTED BEHIND GARAGE ENTRY FEATURE, SEE EAST ELEVATION FOR MOUNTING HEIGHTS

(K) ENTRY ARCH 182 SF (RED OUTLINE - OVERALL SF)

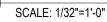




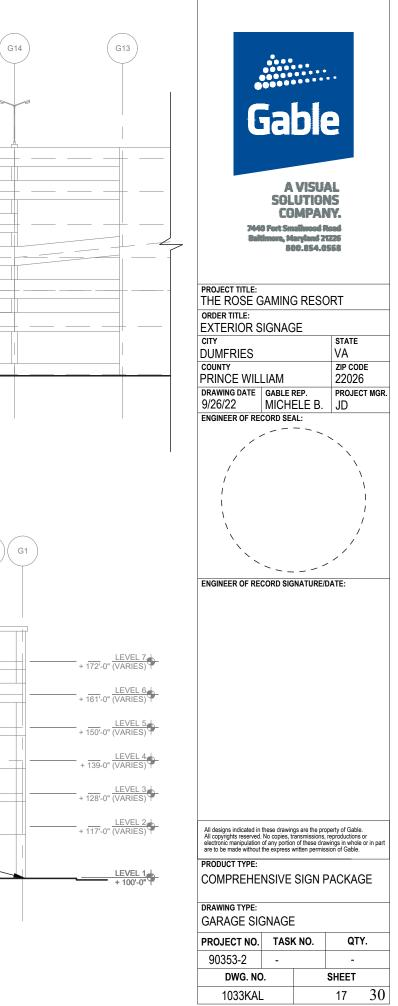
1 GARAGE ELEVATION - EAST (SOUTH END) SCALE: 1/32"=1'-0"



GARAGE ELEVATION - EAST (NORTH END)



2



GENERAL NOTES:

ILLUMINATED: YES

S/F OR D/F: S/F EXACT INSTALL LOCATION TO BE COORDINATED WITH G.C. ELECTRIC TO BE SUPPLIED TO INSTALL LOCATION BY E.C.

NOTES:

1 FACE ILLUMINATED CHANNEL LETTERS:

4" DEEP FAB'D ALUMINUM CHANNEL LETTERS. FACE TO BE TRANS. WHITE ACRYLIC w/a VINYL TRIM CAP. RETURNS & BACKS TO BE ALUMINUM. RETURNS & BACKS TO HAVE A PAINTED FINISH. INTERNAL ILLUMINATION TO BE WHITE LED'S. POWER SUPPLIES TO BE LOCATED INSIDE WIREWAY. MOUNTED TO CONTOUR PANEL.

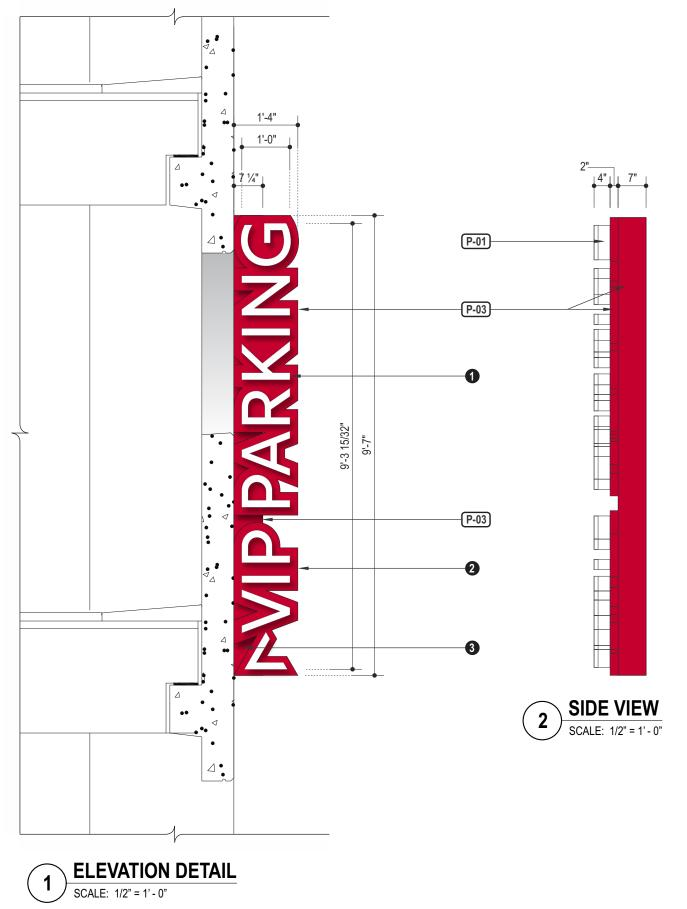
2 CONTOUR PANEL:

2" DEEP FAB'D ALUMINUM PAN. FACE, RETURNS & BACKS TO HAVE A PAINTED FINISH. MOUNTED TO WIREWAY.

3 WIREWAY:

7 1/4" X 7" EXTRUDED ALUMINUM WIREWAY. WIREWAY TO HAVE A PAINTED FINISH. MOUNTED TO EXISTING EXTERIOR FACADE OF GARAGE.

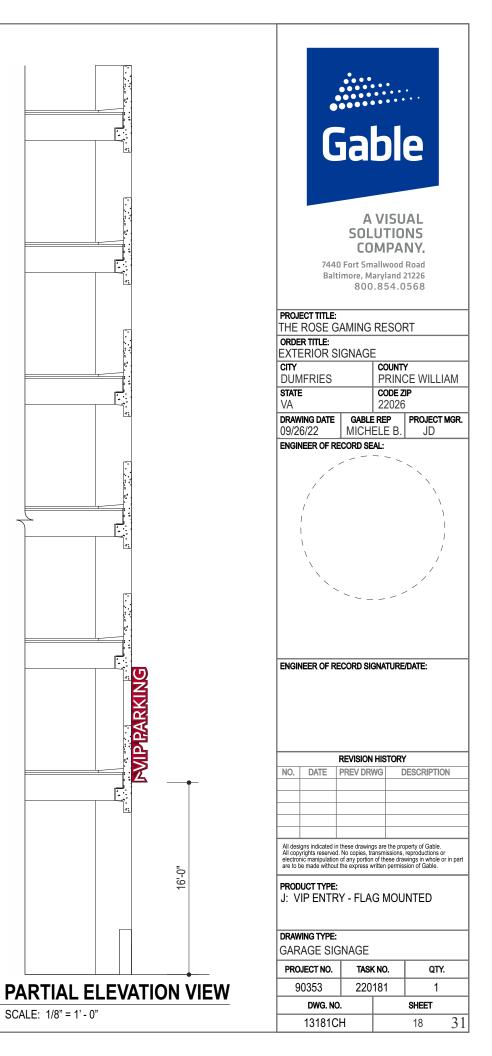
SIGN WEIGHT APROX. = 150 LBS. - SIGN = 12.8 SQ. FT. OF COVERAGE



FINISH SPECIFICATIONS:



ROSE RED, TO MATCH PMS 200C, SATIN FINISH



3

GENERAL NOTES:

ILLUMINATED: YES

S/F OR D/F: S/F EXACT INSTALL LOCATION TO BE COORDINATED WITH G.C. ELECTRIC TO BE PROVIDED BY CLIENTS E.C.

NOTES:

BACKER CABINET:

FABRICATED 5" DEEP ALUMINUM CABINET. TO HOUSE POWER SUPPLIES. AREA BEHIND "THE" TO POPULATED WITH WHITE LED'S. CABINET TO HAVE A PAINTED FINISH. FLUSH MOUNTED TO EXISTING ARCH STRUCTURE.

2 FACE ILLUMINATED CHANNEL LETTERS:


FABRICATED 5" DEEP ALUMINUM CHANNEL LETTERS. FACE TO BE TRANS. WHITE POLYCARBONATE w/ WHITE VINYL TRIM CAP. RETURNS & BACKS TO BE ALUMINUM. RETURNS TO HAVE A PAINTED FINISH. INTERNAL ILLUMINATION TO BE WHITE LED'S. POWER SUPPLIES MOUNTED INSIDE OF BACKER CABINET. "ROSE" LETTERS TO BE FLUSH MOUNTED TO BACKER CABINET. VEHICULAR DIRECTIONAL COPY & ARROWS FLUSH MOUNTED TO ARCH STRUCTURE.

3 ROUTED PUSHED THRU COPY:

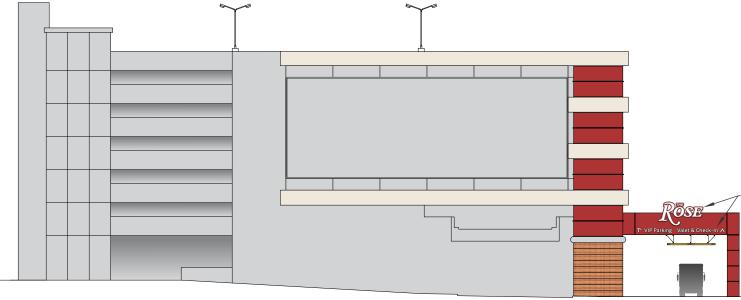
"THE" COPY TO BE ROUTED OUT OF BACKER CABINET FACE. ROUTED OPENINGS TO HAVE ROUTED 1" THICK TRANS. WHITE ACRYLIC PUSHED THRU. COPY TO ILLUMINATE.

THE ROSE WEIGHT APROX. = 700 LBS. DIRECTIONAL COPY WEIGHT APPROX. = 109 LBS. TOTAL WEIGHT (SIGN & SUB FRAME) APPROX. = 1,274 LBS

SIGN = 182 SQ. FT. OF COVERAGE







SOUTH ELEVATION VIEW - GARAGE 3 SCALE: 1/32" = 1' - 0"



FINISH SPECIFICATIONS:

P-01 SATIN WHITE

P-03 ROSE RED, TO MATCH PMS 200C, SATIN FINISH

| 5" ••• 5" | THE | 744 | SOL CO 0 Fort Sm timore, M 800 | VISU UTIO MPA aallwood aryland 0.854.0 | AL NS NY. Road 21226 9568 |
|------------------------|--|---|--|---|---|
| 2 SCALE: 3/16" = 1'-0" | EXTI CITY DUN STATI VA DRAV 09/2 | ERIOR S | GABLE MICH | COUNT PRING CODE Z 22026 REP ELE B. | CE WILLIAM |
| | ENGI | NEER OF R | ECORD SI | | |
| К | NO. | DATE | PREV DR | WG | DESCRIPTION |
| | | | | | |
| | | | | | |
| | electro are to l | igns indicated in yrights reserved nic manipulation be made withou DUCT TYPE: ENTRY A | n of any portior It the express v | h of these dra | operty of Gable. reproductions or wings in whole or in part sion of Gable. |
| | | ce illu Iannel | | | |
| | | VING TYPE: AGE SIO | | | |
| | - | JECT NO. | 1 | < NO. | QTY. |
| | g | 0353 | 220 | 181 | 1 SET EA. |
| | | DWG. NO |). D. | | SHEET |
| | | 13183C | Н | | 19 32 |

GENERAL NOTES:

ILLUMINATED: YES

S/F OR D/F: S/F EXACT INSTALL LOCATION TO BE COORDINATED WITH G.C. ELECTRIC TO BE PROVIDED BY CLIENTS E.C.

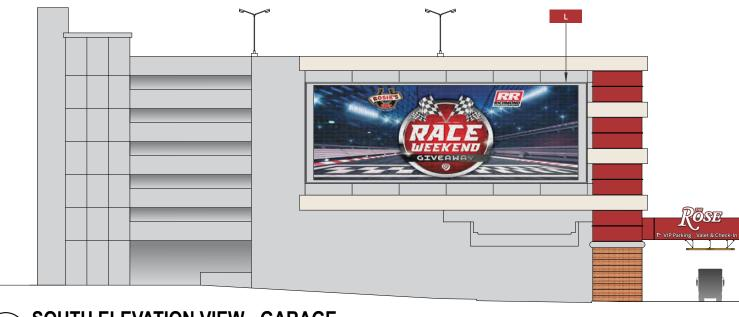
NOTES:

LED DISPLAY:
FULL COLOR LED DISPLAY

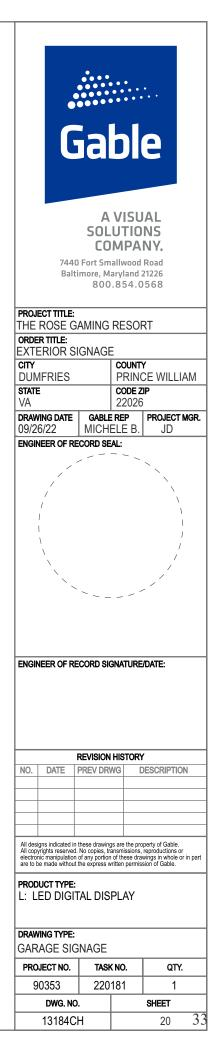
SIGN = 2778 SQ. FT. OF COVERAGE







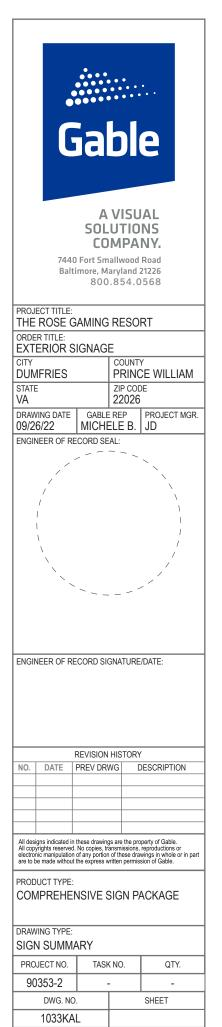




The Rose

Comprehensive Sign Plan Summary

| SIGN ID | PROPOSED SIGNAGE | SIGN TYPE | SIGN DESCRIPTION | QUANTITY | SIZE | SQUARE FOOTAGE | HEIGHT | LOCATION | ILLUMINATION | NOTES |
|---------------|------------------|--------------------------|-----------------------|----------|---|----------------|--|-------------------------------------|---|---|
| SITE SIGNAGE | | | | | | | | | | |
| A | | Freestanding Sign | Entry Monument | 1 | 23'-11" (W) X 18'-2" (H) | 435 SF | 18'-2" to top of monument 17'-3" to top of Rose Sign | South Side of Entrance Drive | Internal Illumination Double-Sided | |
| В | | Freestanding Sign | Vehicular ID | 5 | OVERALL 4'-10" (W) X 13'-0" (H) LED DISPLAY ONLY 3'-1.75" (W) X 6'-3.625" (H) | 63 SF | 13'-0" to top of column LED Display 4'-3" to bottom 10'-6" to top | Along Entry Drive (Right Side) | Internal Illumination Double-Sided | |
| с | | Freestanding Sign | Vehicular Directional | 6 | OVERALL 4'-10" (W) X 13'-0" (H) DIRECTIONAL SIGN ONLY 3'-1.75" (W) X 6'-3.625" (H) | 63 SF | 13'-0" to top of column LED Display 4'-3" to bottom 10'-6" to top | Along Entry Drive (Left Side) | Internal Illumination Double-Sided | Messaging will vary based on sign location |
| D | | Freestanding Sign | Light Post Banners | 32 | 1'-8" (W) X 4'-0" (H) | 6.6 SF | 9'-6" to bottom 13'-6" to top | Fixed to light posts per plan | Non-Illuminated Double-Sided | |
| HOTEL SIGNAGE | | 1 | | | | ſ | 1 | 1 | r | |
| E | | Building Mounted Sign | Rose Logo and Stem | 2 | 11'-1" (W) X 47'-0" (H) | 236 SF | 23'-5" to bottom 70'-2" to top | Hotel Façade, North-East Elevation | Internally Illuminated Single-Sided | |
| F | SROSE | Building Mounted Sign | Rose Logo | 1 | 37'-11 5/8" (W) X 14'-11 1/2" (H) | 568 SF | 82'-4 1/2" to bottom 97'-4" to top | Hotel Parapet, North-West Elevation | Internally Illuminated Single-Sided | |




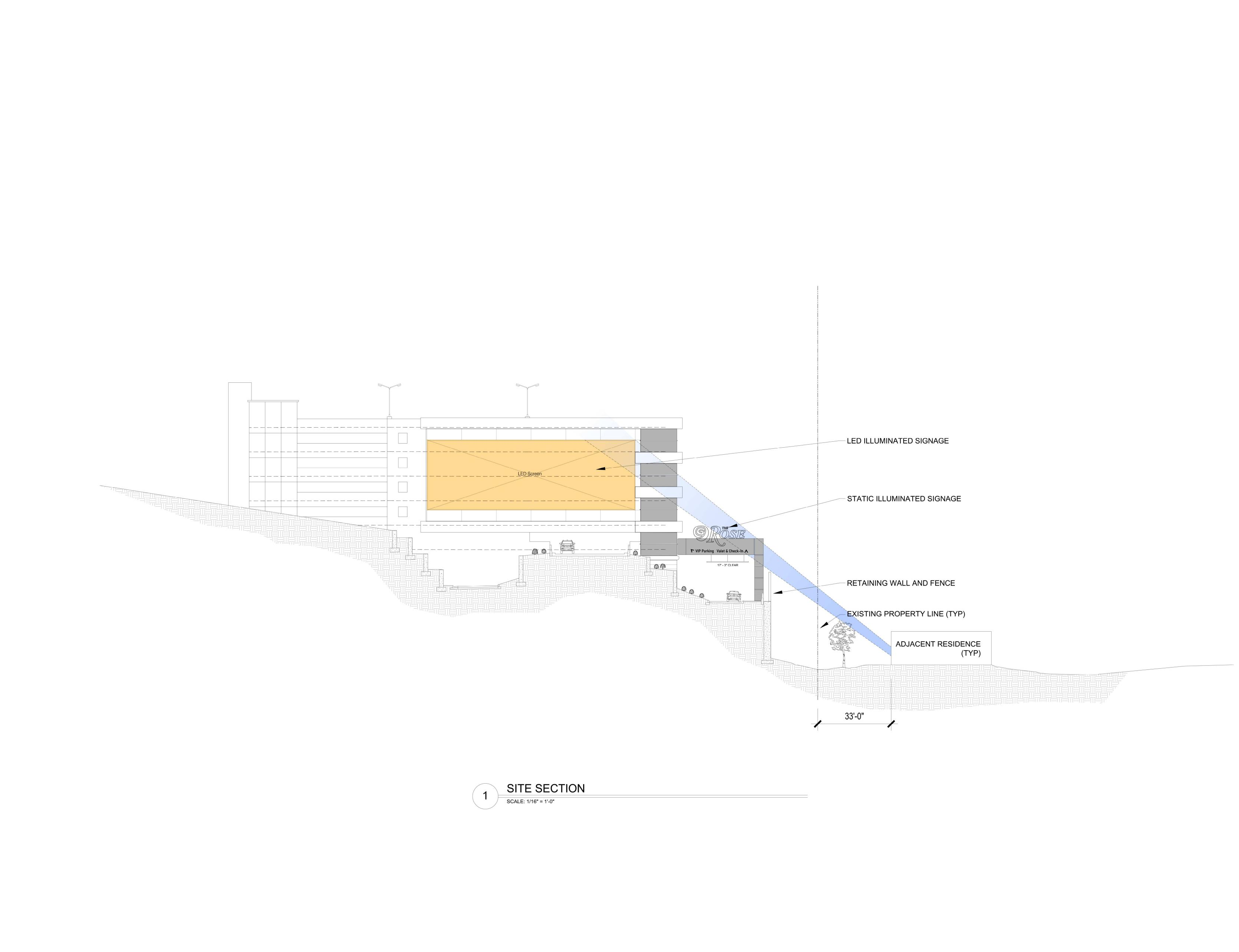
The Rose

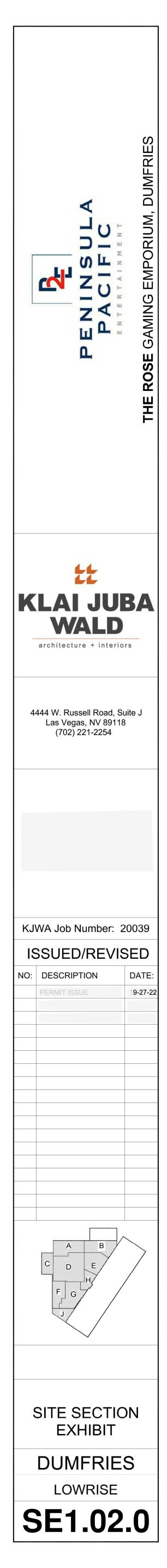
Comprehensive Sign Plan Summary

| SIGN ID | PROPOSED SIGNAGE | SIGN TYPE | SIGN DESCRIPTION | QUANTITY | SIZE | SQUARE FOOTAGE | HEIGHT | LOCATION | ILLUMINA | | |
|--------------|---|--------------------------|------------------|----------|---|----------------|-------------------------------------|-------------------------------------|-------------------------------------|--|--|
| GARAGE SIGNA | ARAGE SIGNAGE | | | | | | | | | | |
| G | Rose | Building Mounted Sign | Rose Name | 1 | 18'-3" (W) X 35'-1" (H) | 640 SF | 33'-4" to bottom 68'-5" to top | Garage Façade, North Elevation | Internal Illuminat Single-Sio | | |
| н | Ø | Building Mounted Sign | Rose Icon | 1 | 26'-8" (W) X 27'-0" (H) | 720 SF | 36'-9" to bottom 63'-9" to top | Garage Façade, North Elevation | Interna Illumina Single-Si | | |
| I | Valet & Check-In- | Building Mounted Sign | Entry Garage | 1 | OVERALL: 38'-0" (W) X 6'-5" (H) LETTERS ONLY 27'-1" (W) X 2'-6" (H) | 68 SF | 14'-4" to bottom 20'-9" to top | Garage Façade, North Elevation | Interna Illumina Single-Sio | | |
| L | MIPIPARKING | Building Mounted Sign | VIP Entry | 1 | 1'-4" (W) X 9'-7" (H) | 12.8 SF | 16'-0" to bottom 25'-7" to top | Garage Façade, East Elevation | Interna Illumina Single-Si | | |
| к | ROSE ► VIP Parking Valet & Check-In A | Building Mounted Sign | Entry Arch | 1 | LOGO 15'-0" (W) X 8'-0" (H) DIRECTIONAL LETTERS 29'-2" (W) X 1'-4" (H) | 182 SF | 21'-2" to bottom 31'-7.5" to top | Garage Arch Façade, South Elevation | Interna Illumina Single-Sid | | |
| L | | Building Mounted Sign | LED Display | 1 | 88'-2" (W) X 31'-6" (H) | 2,778 SF | | Garage Façade, South Elevation | Interna Illumina Single-Si | | |

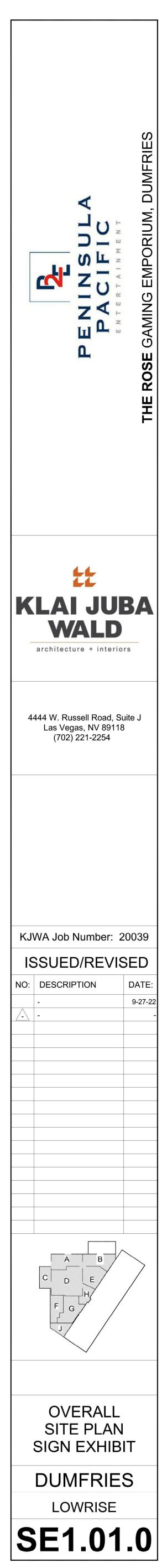
| NATION | NOTES |
|--------------------------|-------|
| | |
| nally nated -Sided | |
| | |















AGENDA ITEM REQUEST FORM

Item Type

| Award | Proclamation | Resolution/Ordinance Motion | Discussion | | | | | |
|---|--------------|-----------------------------|------------|--|--|--|--|--|
| Statement of Purpose | | | | | | | | |
| Resolution to Schedule a Public Hearing for CSP2022-001 | | | | | | | | |
| Background/References | | | | | | | | |

Please see the attached resolution.

Fiscal Impact

N/A

Suggested Motion

Set Public Hearing Date for October 18, 2022.

Requested Meeting Date

October 18, 2022

<u>Attachments</u>